Impacts, Risks, and Adaptation in the United States: Fourth National Climate Assessment, Volume II



Hawai'i and U.S.-Affiliated Pacific Islands

Federal Coordinating Lead Author David Helweg DOI Pacific Islands Climate Adaptation Science Center

Chapter Lead Victoria Keener East-West Center

Chapter Authors Susan Asam ICF

Seema Balwani National Oceanic and Atmospheric Administration

Maxine Burkett University of Hawai'i at Mānoa

Charles Fletcher University of Hawai'i at Mānoa

Thomas Giambelluca University of Hawai'i at Mānoa

Review Editor Jo-Ann Leong Hawai'i Institute of Marine Biology

Technical Contributors are listed at the end of the chapter.

Recommended Citation for Chapter

Keener, V., D. Helweg, S. Asam, S. Balwani, M. Burkett, C. Fletcher, T. Giambelluca, Z. Grecni, M. Nobrega-Olivera, J. Polovina, and G. Tribble, 2018: Hawai'i and U.S.-Affiliated Pacific Islands. In *Impacts*, Risks, and *Adaptation in the United States: Fourth National Climate Assessment*, Volume II [Reidmiller, D.R., C.W. Avery, D.R. Easterling, K.E. Kunkel, K.L.M. Lewis, T.K. Maycock, and B.C. Stewart (eds.)]. U.S. Global Change Research Program, Washington, DC, USA, pp. 1242–1308. doi: 10.7930/NCA4.2018.CH27

On the Web: <u>https://nca2018.globalchange.gov/chapter/hawaii-pacific</u>

Zena Grecni East-West Center

Malia Nobrega-Olivera University of Hawai'i at Mānoa

Jeffrey Polovina NOAA Pacific Islands Fisheries Science Center

Gordon Tribble USGS Pacific Island Ecosystems Research Center

Impacts, Risks, and Adaptation in the United States: Fourth National Climate Assessment, Volume II Hawai'i and U.S.-Affiliated Pacific Islands



Key Message 1

Honolulu, Hawai'i

Threats to Water Supplies

Dependable and safe water supplies for Pacific island communities and ecosystems are threatened by rising temperatures, changing rainfall patterns, sea level rise, and increased risk of extreme drought and flooding. Islands are already experiencing saltwater contamination due to sea level rise, which is expected to catastrophically impact food and water security, especially on low-lying atolls. Resilience to future threats relies on active monitoring and management of watersheds and freshwater systems.

Key Message 2

Terrestrial Ecosystems, Ecosystem Services, and Biodiversity

Pacific island ecosystems are notable for the high percentage of species found only in the region, and their biodiversity is both an important cultural resource for island people and a source of economic revenue through tourism. Terrestrial habitats and the goods and services they provide are threatened by rising temperatures, changes in rainfall, increased storminess, and land-use change. These changes promote the spread of invasive species and reduce the ability of habitats to support protected species and sustain human communities. Some species are expected to become extinct and others to decline to the point of requiring protection and costly management.

Key Message 3

Coastal Communities and Systems

The majority of Pacific island communities are confined to a narrow band of land within a few feet of sea level. Sea level rise is now beginning to threaten critical assets such as ecosystems, cultural sites and practices, economies, housing and energy, transportation, and other forms of infrastructure. By 2100, increases of 1–4 feet in global sea level are very likely, with even higher levels than the global average in the U.S.-Affiliated Pacific Islands. This would threaten the food and freshwater supply of Pacific island populations and jeopardize their continued sustainability and resilience. As sea level rise is projected to accelerate strongly after mid-century, adaptation strategies that are implemented sooner can better prepare communities and infrastructure for the most severe impacts.

Key Message 4

Oceans and Marine Resources

Fisheries, coral reefs, and the livelihoods they support are threatened by higher ocean temperatures and ocean acidification. Widespread coral reef bleaching and mortality have been occurring more frequently, and by mid-century these events are projected to occur annually, especially if current trends in emissions continue. Bleaching and acidification will result in loss of reef structure, leading to lower fisheries yields and loss of coastal protection and habitat. Declines in oceanic fishery productivity of up to 15% and 50% of current levels are projected by mid-century and 2100, respectively, under the higher scenario (RCP8.5).

Key Message 5

Indigenous Communities and Knowledge

Indigenous peoples of the Pacific are threatened by rising sea levels, diminishing freshwater availability, and shifting ecosystem services. These changes imperil communities' health, wellbeing, and modern livelihoods, as well as their familial relationships with lands, territories, and resources. Built on observations of climatic changes over time, the transmission and protection of traditional knowledge and practices, especially via the central role played by Indigenous women, are intergenerational, place-based, localized, and vital for ongoing adaptation and survival.

Key Message 6

Cumulative Impacts and Adaptation

Climate change impacts in the Pacific Islands are expected to amplify existing risks and lead to compounding economic, environmental, social, and cultural costs. In some locations, climate change impacts on ecological and social systems are projected to result in severe disruptions to livelihoods that increase the risk of human conflict or compel the need for migration. Early interventions, already occurring in some places across the region, can prevent costly and lengthy rebuilding of communities and livelihoods and minimize displacement and relocation.

Executive Summary

The U.S. Pacific Islands are culturally and environmentally diverse, treasured by the 1.9 million people who call

them home. Pacific islands are particularly vulnerable to climate change impacts due to their exposure and isolation, small size, low elevation (in the case of atolls), and concentration of infrastructure and economy along the coasts. A prevalent cause of year-to-year changes in climate patterns around the globe¹ and in the Pacific Islands region² is the El Niño–Southern Oscillation (ENSO). The El Niño and La Niña phases of ENSO can dramatically affect precipitation, air and ocean temperature, sea surface height, storminess, wave size, and trade winds. It is unknown exactly how the timing and intensity of ENSO will continue to change in the coming decades, but recent climate model results suggest a doubling in frequency of both El Niño and La Niña extremes in this century as compared to the 20th century under scenarios with more warming, including the higher scenario (RCP8.5).^{3,4}

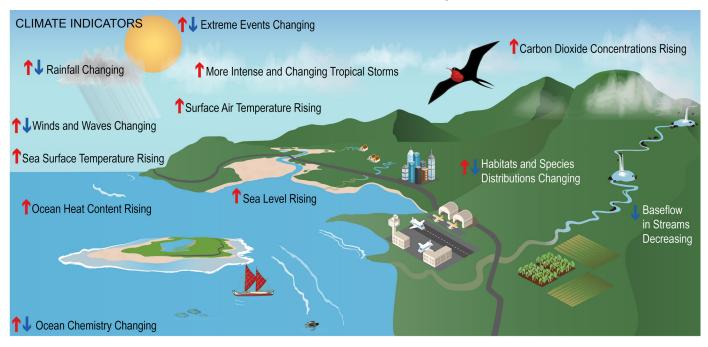
On islands, all natural sources of freshwater come from rainfall received within their limited land areas. Severe droughts are common, making water shortage one of the most important climate-related risks in the region.⁵ As temperature continues to rise and cloud cover decreases in some areas, evaporation is expected to increase, causing both reduced water supply and higher water demand. Streamflow in Hawai'i has declined over approximately the past 100 years, consistent with observed decreases in rainfall.⁶

The impacts of sea level rise in the Pacific include coastal erosion,^{7,8} episodic flooding,^{9,10} permanent inundation,¹¹ heightened exposure to marine hazards,¹² and saltwater intrusion to surface water and groundwater systems.^{13,14} Sea level rise will disproportionately affect the tropical Pacific¹⁵ and potentially exceed the global average.^{16,17}

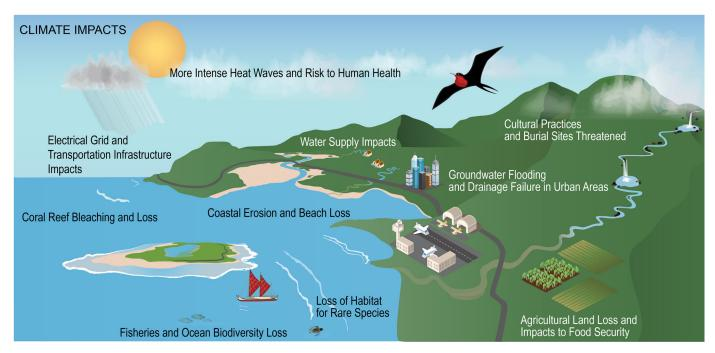
Invasive species, landscape change, habitat alteration, and reduced resilience have resulted in extinctions and diminished ecosystem function. Inundation of atolls in the coming decades is projected to impact existing onisland ecosystems.¹⁸ Wildlife that relies on coastal habitats will likely also be severely impacted. In Hawai'i, coral reefs contribute an estimated \$477 million to the local economy every year.¹⁹ Under projected warming of approximately 0.5°F per decade, all nearshore coral reefs in the Hawai'i and Pacific Islands region will experience annual bleaching before 2050. An ecosystem-based approach to international management of open ocean fisheries in the Pacific that incorporates climate-informed catch limits is expected to produce more realistic future harvest levels and enhance ecosystem resilience.²⁰

Indigenous communities of the Pacific derive their sense of identity from the islands. Emerging issues for Indigenous communities of the Pacific include the resilience of marinemanaged areas and climate-induced human migration from their traditional lands. The rich body of traditional knowledge is place-based and localized²¹ and is useful in adaptation planning because it builds on intergenerational sharing of observations.²² Documenting the kinds of governance structures or decision-making hierarchies created for management of these lands and waters is also important as a learning tool that can be shared with other island communities.

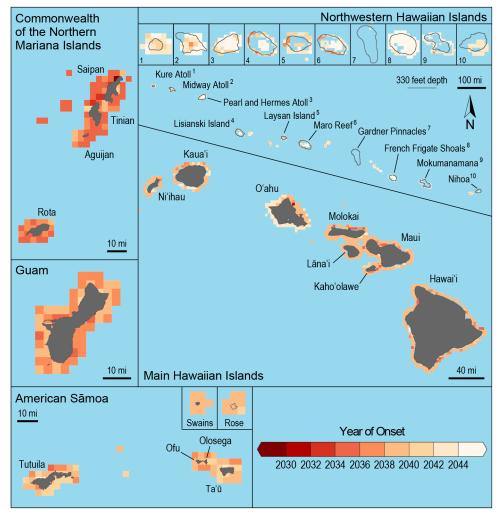
Across the region, groups are coming together to minimize damage and disruption from coastal flooding and inundation as well as other climate-related impacts. Social cohesion is already strong in many communities, making it possible to work together to take action. Early intervention can lower economic, environmental, social, and cultural costs and reduce or prevent conflict and displacement from ancestral land and resources.







Monitoring regional indicator variables in the atmosphere, land, and ocean allows for tracking climate variability and change. (top) Observed changes in key climate indicators such as carbon dioxide concentration, sea surface temperatures, and species distributions in the U.S.-Affiliated Pacific Islands region result in (bottom) impacts to multiple sectors and communities, including built infrastructure, natural ecosystems, and human health. Connecting changes in climate indicators to how impacts are experienced is crucial in understanding and adapting to risks across different sectors. *From Figure 27.2 (Source: adapted from Keener et al. 2012).*²³



Projected Onset of Annual Severe Coral Reef Bleaching

The figure shows the years when severe coral reef bleaching is projected to occur annually in the Hawai'i and U.S.-Affiliated Pacific Islands region under a higher scenario (RCP8.5). Darker colors indicate earlier projected onset of coral bleaching. Under projected warming of approximately 0.5°F per decade, all nearshore coral reefs in the region will experience annual bleaching before 2050. From *Figure 27.10 (Source: NOAA)*.

Background

The U.S. Pacific Islands (Figure 27.1) are culturally and environmentally diverse, treasured by the 1.9 million people who call them home. The region comprises a vast ocean territory and more than 2,000 islands that vary in elevation, from high volcanic islands such as Mauna Kea on Hawai'i Island (13,796 feet) to much lower islands and atolls such as Majuro Atoll in the Republic of the Marshall Islands (the highest point on Majuro is estimated at 9 feet).^{24,25,26} Its environments span the deepest point in the ocean (Mariana Trench National Monument) to the alpine summits of Hawai'i Island.²³ The region supports globally important marine and terrestrial biodiversity, as well as stunning cultural diversity (over 20 Indigenous languages are spoken).²³

The U.S. Pacific Islands region is defined by its many contrasting qualities. While the area is a highly desirable tourist destination, with Hawai'i and the U.S.-Affiliated Pacific Islands (USAPI) drawing more than 10 million tourists in 2015,²⁷

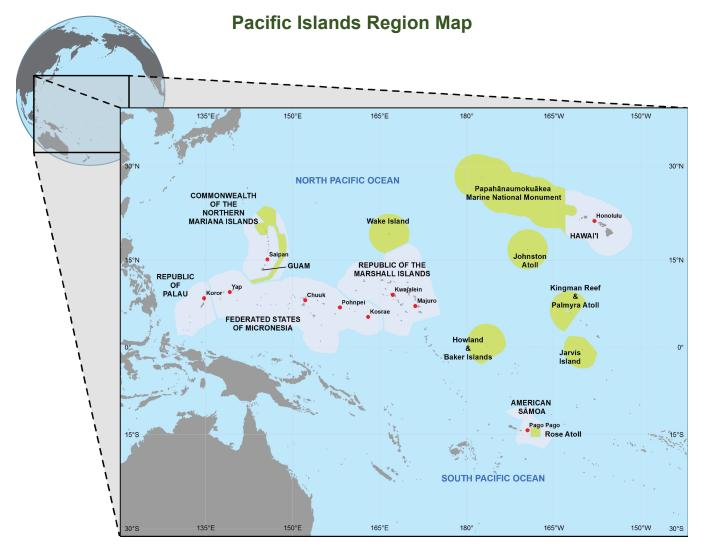


Figure 27.1: The U.S. Pacific Islands region includes the state of Hawai'i, as well as the U.S.-Affiliated Pacific Islands (USAPI): the Territories of Guam and American Sāmoa (AS), the Commonwealth of the Northern Mariana Islands (CNMI), the Republic of Palau (RP), the Federated States of Micronesia (FSM), and the Republic of the Marshall Islands (RMI). While citizens of Guam and the CNMI are U.S. citizens, those from AS are U.S. nationals. Under the Compact of Free Association (COFA), citizens from FSM, RP, and RMI can live and work in the United States without visas, and the U.S. armed forces are permitted to operate in COFA areas. On this map, shaded areas indicate the exclusive economic zone of each island, including regional marine national monuments (in green). Source: adapted from Keener et al. 2012.²³

living in the islands carries climate-related risks, such as those from tropical cyclones, coastal flooding and erosion, and limited freshwater supplies. Because of the remote location and relative isolation of the islands, energy and food supplies are shipped in at high costs.

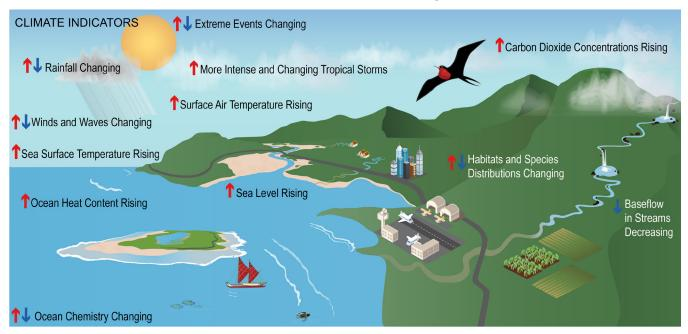
For example, Hawai'i has the highest average electricity rate in the United States (more than twice the national average),²⁸ and more than 85% of food is imported on most islands (see Ch. 17: Complex Systems and Ch. 20: U.S. Caribbean, Background and KM 5 for more information on the importance of regional supply chains).^{29,30,31} Though the islands are small, they are seats for key military commands, with forces stationed and deployed throughout the region providing strategic defense capabilities to the United States.

Despite the costs and risks, Pacific Islanders have deep ties to the land, ocean, and natural resources, and they place a high value on the environmental, social, and physical benefits associated with living there. Residents engage in diverse livelihoods within the regional economy, such as tourism, fishing, agriculture, military jobs, and industry, and they also enjoy the pleasant climate and recreational opportunities. Important challenges for the region include improving food and water security, managing drought impacts, protecting coastal environments and relocating coastal infrastructure, assessing climate-induced human migration, and increasing coral reef resilience to warming and acidifying oceans.

New Research Validates and Expands on Previous Assessment Findings

In previous regional climate assessments, key findings focused on describing observed trends and projected changes in climate indicator variables for specific sectors.^{23,32} In many cases, new observations and projections indicate that there is less time than previously thought for decision-makers to prepare for climate impacts. Regionally, air and sea surface temperatures continue to increase, sea level continues to rise, the ocean is acidifying, and extremes such as drought and flooding continue to affect the islands.³³ New regional findings include (Figure 27.2)

- a limited set of detailed statistical and dynamical downscaled temperature, rainfall, and drought projections for Hawai'i (unlike the 48 contiguous states, Hawai'i—like the Alaska and U.S. Caribbean regions—does not have access to numerous downscaled climate projections; see Key Messages 1 and 6);^{34,35,36}
- projected future changes to winds and waves due to climate change, which affect ecosystems, infrastructure, freshwater availability, and commerce (see Key Message 3);^{37,38}
- more spatially refined and physically detailed estimates showing increased sea level rise for this century (see Key Messages 3 and 6);^{17,39}
- models of how central Pacific tropical cyclone tracks are shifting north (see Key Message 3);⁴⁰
- identification of urbanized areas vulnerable to flooding from rising groundwater and erosion (see Key Messages 1, 3, and 6);^{8,41}
- detailed assessment of vulnerability to sea level rise in Hawai'i (see Key Message 3);⁴²
- climate vulnerability assessments for endemic and endangered birds and plants showing shifting habitats (see Key Messages 2 and 5);^{43,44} and
- projections that corals will bleach annually throughout the entire Pacific Islands region by 2045 if current warming continues (the worst bleaching event ever observed occurred during the El Niño of 2015–2016; Key Messages 4 and 6).^{45,46,47,48}



Climate Indicators and Impacts

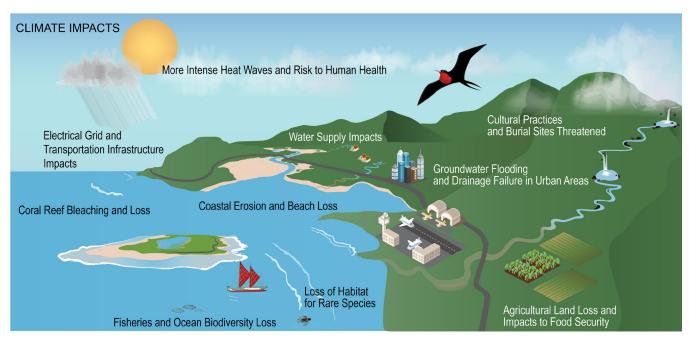


Figure 27.2: Monitoring regional indicator variables in the atmosphere, land, and ocean allows for tracking climate variability and change. (top) Observed changes in key climate indicators such as carbon dioxide concentration, sea surface temperatures, and species distributions in the Hawai'i and U.S.-Affiliated Pacific Islands region result in (bottom) impacts to multiple sectors and communities, including built infrastructure, natural ecosystems, and human health. Connecting changes in climate indicators to how impacts are experienced is crucial in understanding and adapting to risks across different sectors. Source: adapted from Keener et al. 2012.²³

Box 27.1: El Niño-Southern Oscillation (ENSO) and Year-to-Year Climate Variability

The El Niño–Southern Oscillation (ENSO) phenomenon is a prevalent cause of yearto-year changes in climate patterns globally¹ and in the Pacific Islands region.² The effects of ENSO can be magnified when it is in phase with longer periodic cycles such as the Pacific Decadal Oscillation and the Interdecadal Pacific Oscillation.⁴⁹ The El Niño and La Niña phases of ENSO can dramatically affect precipitation, air and ocean temperature, sea surface height, storminess, wave size, and trade winds (for details about the different patterns of global climate variability, see Perlwitz et al. 2017).¹

Figure 27.3 shows how the typical seasonal patterns of rainfall, sea level, and storminess in El Niño and La Niña play out across the region, during which severe droughts can occur in the central and western Pacific and large areas of coral reefs can experience bleaching.50,51 The strength of these ENSO-related patterns in the short term can make it difficult to detect the more gradual, longterm trends of climatic change. Understanding and anticipating ENSO effects, however, is important for planning for climate impacts on island communities and natural resources. Already, increases in the strength of El Niño and La Niña events have been observed (though the link between these observed changes and human causes is unclear).^{3,52} It is unknown exactly how the timing and intensity of ENSO will continue to change in the coming decades, but recent climate model results suggest a doubling in frequency of both El Niño and La Niña extremes in the 21st century as compared to the 20th century under scenarios with more warming, including the higher scenario (RCP8.5).3,4

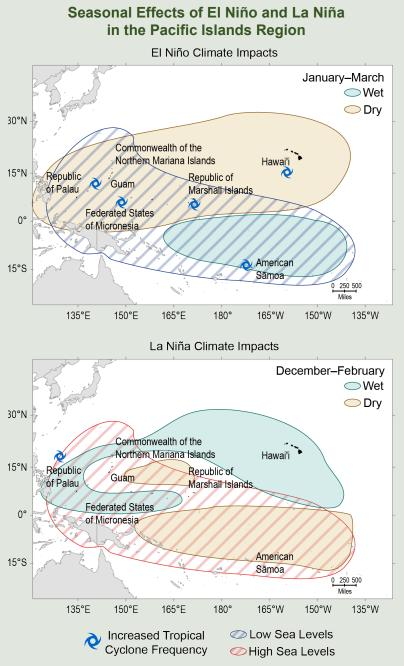


Figure 27.3: A prevalent cause of year-to-year changes in climate patterns in the U.S. Pacific Islands region is the El Niño–Southern Oscillation (ENSO) phenomenon. These maps show how (top) El Niño and (bottom) La Niña most commonly affect precipitation, sea level, and storm frequency in the Pacific Islands region in the year after an ENSO event. During certain months in the boreal (northern) winter, El Niño and La Niña commonly produce patterns that are different from those following an ENSO neutral year. After an El Niño, islands in the central Pacific (such as Hawai'i) and islands in the western Pacific (such as the Republic of Palau and Guam) experience drier than normal conditions from January to March, while the western and southern Pacific see abnormally low sea levels. After a La Niña, the patterns are reversed and occur earlier (December through February).⁵⁰

Risks and Adaptation Options Vary with Geography

In the U.S. Pacific Islands region, the severity of the impacts of climate change differ among communities. A number of factors affect both the level of risk and a community's approach to responding to that risk: geography (for example, high-elevation islands versus low-elevation atolls), the proximity of critical infrastructure to the coast, governance structure, cultural practices, and access to adaptation funding. As in the U.S. Caribbean (see Ch. 20: U.S. Caribbean), climate change is projected to impact the U.S. Pacific Islands through changes in ecosystem services, increased coastal hazards, and extreme events. Adaptation options in both regions are unique to their island context and more limited than in continental settings.

While uncertainty will always exist about future climate projections and impacts, communities and governments in the U.S. Pacific Islands region are planning proactively. Already, policy initiatives and adaptation programs are significant and include the accreditation of the Secretariat of the Pacific Regional Environment Programme (SPREP) to the Green Climate Fund,⁵³ the passage of the Hawai'i Climate Adaptation Initiative Act,⁵⁴ and the creation of separate climate change commissions for the City and County of Honolulu (established 2018) and the State of Hawai'i (established 2017). To increase coordination of adaptation and mitigation initiatives across the region and foster future climate leadership, island nations and the State of Hawai'i signed the Majuro Declaration.⁵⁵ These initiatives are moving adaptation science forward, for example, by increasing freshwater supply, upgrading vulnerable infrastructure, and creating legal frameworks for state and local governments to build climate resilience into current and future plans and policies.

Key Message 1

Threats to Water Supplies

Dependable and safe water supplies for Pacific island communities and ecosystems are threatened by rising temperatures, changing rainfall patterns, sea level rise, and increased risk of extreme drought and flooding. Islands are already experiencing saltwater contamination due to sea level rise, which is expected to catastrophically impact food and water security, especially on low-lying atolls. Resilience to future threats relies on active monitoring and management of watersheds and freshwater systems.

On islands, all natural sources of freshwater come from rainfall received within their limited land areas. Piping water from neighboring states is not an option, making islands uniquely vulnerable to climate-driven variations and changes in rainfall, rates of evaporation, and water use by plants. The reliability of precipitation is a key determinant of ecosystem health, agricultural sustainability, and human habitability.

Severe droughts are common, making water shortage one of the most important climate-related risks in the region.⁵ In water emergencies, some islands rely on temporary water desalination systems or have water sent by ship, both of which are costly but life-saving measures (Figure 27.4).⁵⁶ Droughts occur naturally in this region and are often associated with El Niño events. Rainfall in Hawai'i and the U.S.-Affiliated Pacific Islands (USAPI) is strongly affected by seasonal movement of the intertropical convergence zone and ENSO (see Box 27.1). Similarly, other patterns of climate variability, such as the Pacific Decadal Oscillation, produce strings of wet or dry years lasting decades in the region. Because of this natural



Emergency Drought Response Action for Island Residents

Figure 27.4: U.S. Navy sailors unload reverse osmosis water supply systems in the Republic of the Marshall Islands in 2013 to provide relief from severe drought. The systems will produce potable water for more than 15,000 Ebeye Island residents. Photo credit: Mass Communication Specialist 2nd Class Tim D. Godbee, U.S. Navy.

variability, including dry seasons and frequent dry years, Pacific islands are highly vulnerable to any climate shifts that reduce rainfall and increase the duration and severity of droughts.

Compounding the direct effects of climate change, such as changing rainfall patterns, are the impacts of sea level rise on groundwater and groundwater-fed surface environments, such as wetlands and open lakes and ponds in low islands. For atoll islands, residents depend on shallow aquifers for some of their domestic water needs and for food production.⁵⁷ Rising sea level leads to a higher frequency of overwash events,⁵⁸ during which seawater inundates large parts of the islands and contaminates freshwater aquifers, wetlands, and other aquifer-fed environments. Overwash events already periodically occur during unusually high tides as a result of storm-driven waves or because of tsunamis. Rising sea level greatly increases the risk of groundwater contamination when these events occur.

Climate shifts have already been observed in the region, with increases in temperature and changes in rainfall. In Hawai'i, temperature has risen by 0.76°F over the past 100 years (Figure 27.5),⁵⁹ and 2015 and 2016 were the warmest years on record. Higher temperatures increase evaporation, reducing water supply and increasing water demand. Hawai'i rainfall has been trending downward for decades, with the period since 2008 being particularly dry.⁶⁰ These declines have occurred in both the wet and dry seasons and have affected all the major islands (Figure 27.6). In Micronesia, rainfall has generally decreased in the east, remained steady for some islands in the west (for example, Guam), and increased for other islands in the west.^{23,32,61,62}

The set of global and regional climate model outputs available for the U.S. Pacific Islands region shows a range of possible future precipitation changes, with implications for economic and policy choices. In Hawai'i, end-of-century rainfall projections under a higher scenario (RCP8.5) range from small increases to increases of to up to 30% in wet areas, and from small decreases to decreases of up to 60% in dry areas.^{34,35}

Using global climate model results for the lower scenario (RCP4.5) (see the Scenario Products section of App. 3), rainfall in Micronesia is projected to become as much as 10% lower to as much as 20% higher than at present within the next several decades, changes that are within the range of natural variability.⁶³ Changes are projected to be slightly greater by the end of the century but still within the –10% to +20% range for Micronesia.⁶³ In American Sāmoa, rainfall is projected to increase by up to 10% by mid-century compared with the present, with additional slight increases by the end of the century.

While rainfall in Hawai'i generally has been decreasing, it is also becoming more extreme.^{64,65} Both extreme heavy rainfall events (causing increased runoff, erosion, and flooding) and droughts (causing water shortages) have become more common.⁶⁶ The number of consecutive wet days and the number of consecutive dry days are both increasing in Hawaiʻi.⁶⁶ In American Sāmoa, drought magnitude and duration have minimal decreasing trends.²³

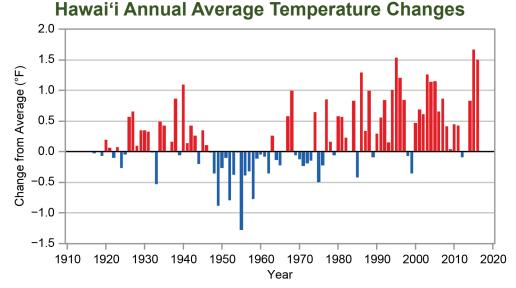
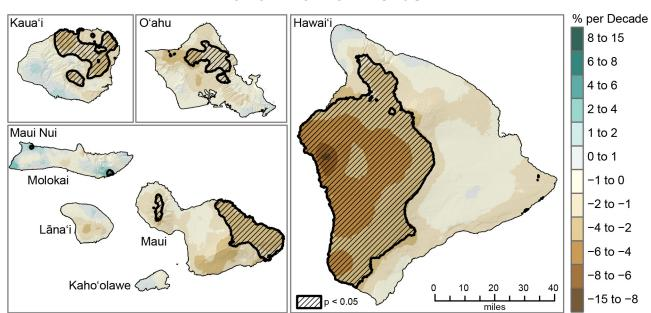


Figure 27.5: In Hawai'i, annual average temperatures over the past century show a statistically significant warming trend, although both warming and cooling periods occurred. Based on a representative network of weather stations throughout the islands, this figure shows the difference in annual average temperature as compared to the average during 1944–1980 (this period was selected as the baseline because it has the greatest number of index stations available), with red bars showing years with above average temperatures and blue bars showing years with below average temperatures. As temperature continues to rise across the region and cloud cover decreases in some areas, evaporation is expected to increase, causing both reduced water supply and higher water demand. Source: University of Hawai'i at Mānoa, Department of Geography and Environment.



Hawai'i Rainfall Trends

Figure 27.6: The figure shows the changes in annual rainfall (percent per decade) from 1920 to 2012 for the State of Hawai'i. Statistically significant trends are indicated with black hatching. Almost the entire state has seen rainfall decreases since 1920. The sharpest downward trends are found on the western part of Hawai'i Island. On other islands, significant decreases have occurred in the wetter areas. Source: adapted from Frazier & Giambelluca 2017.⁶⁰ © Royal Meteorological Society.

Higher rates of evaporation can strongly affect water resources by reducing the amount of water available (water supply) and by increasing the amount of water needed for irrigation and outdoor residential uses (water demand). Increasing temperatures throughout the Hawai'i–USAPI region and decreased cloud cover in some areas will cause increases in rates of evaporation. These increases will worsen effects of reduced rainfall by further reducing water supply and simultaneously increasing water demand.

Streamflow in Hawai'i has declined over approximately the past 100 years, consistent with observed decreases in rainfall.⁶ Trends showing low flows becoming lower indicate declining groundwater levels. On islands such as O'ahu, water supply is mainly derived from groundwater.⁶⁷ If these declines continue due to further reductions in rainfall and/or increases in evaporation, groundwater availability will be impaired. Chronic water shortages are possible as rainfall decreases and both evaporation and the water requirements of a growing human population increase.

Given the small land areas and isolation of islands, and the current high level of year-toyear climate variability, even small changes in average climate are likely to cause extreme hardship. In the USAPI, subsistence-based agriculture persists, but the cultural and economic conditions that provided resilience have been eroded by the effects of colonization and globalization.⁶⁸ Hence, especially severe impacts of climate shifts are expected in these communities. Decreases in precipitation, together with saltwater contamination of groundwater systems due to sea level rise, threaten water and food security in some locations.^{18,69,70}

Adaptation. Impacts and risks from climate change will vary due to differences in hydrological characteristics and the governance

and adaptive capacity of each island. To address ongoing and future impacts of these changes, adaptive capacity can be enhanced by enabling individual island communities to identify and prioritize climate-related risks.⁷¹ In Hawai'i, adaptation to address water shortages is already taking place through successful water conservation programs (see Case Study "Planning for Climate Impacts on Infrastructure"), watershed protection (Watershed Partnerships), drought planning (Commission on Water Resource Management), and changes in plumbing codes and policies (Fresh Water Initiative) to enhance groundwater recharge and wastewater reuse.^{72,73}

In the USAPI, potential adaptation measures include development or improvement of emergency water shortage planning, including portable desalination systems and rapidresponse drinking water shipments, although the high costs would prohibit larger desalination plants on most islands and atolls without international aid or other finance mechanisms.^{74,75} Island communities can also improve their resilience to water shortages by increasing both rooftop water catchment and storage system capacity and by adopting droughtresistant and salt-tolerant crop varieties.

Throughout the region, the number of climate and water resources monitoring stations has declined,^{23,76,77} reducing the ability of researchers to project future changes in climate. Restoring and enhancing monitoring of rainfall, evaporation-related climate variables (net radiation, air temperature, humidity, and wind speed), soil moisture, streamflow, and groundwater levels—critically important information for understanding, planning, and assessing adaptation actions—are prerequisites to building adaptive capacity to address the impacts of climate change on water resources.

Case Study: Planning for Climate Impacts on Infrastructure with the Honolulu Board of Water Supply (BWS)

The City and County of Honolulu Board of Water Supply (BWS) serves approximately one million customers on the island of O'ahu, Hawai'i, with about 145 million gallons per day (mgd) of potable (drinkable) groundwater and 10 mgd of nonpotable water.⁷⁸ The municipal system supports a large urban center, but the infrastructure is deteriorating.⁷⁸ Following the release of the 2012 Pacific Islands Regional Climate Assessment,²³ the BWS was concerned that changing climate patterns would affect both the quality and quantity of the water supply. Available projections showed increasing air temperature and drought risk,^{23,34,35,36,60} reduced aquifer recharge, and coastal erosion that will impact wells and infrastructure.⁴¹

To proactively increase their capacity to respond and adapt to impacts of climate variability and change, the BWS was already implementing holistic long-term strategies to increase supply and lessen demand, including watershed management, groundwater protection, and a water conservation program. Because of these strategies, from 1990 to 2010, per capita use decreased from 188 to 155 mgd. However, total demand is still projected to increase 5% to 15% by 2040 due in part to population growth, with the most increases in areas of existing high population density.⁷⁸

In 2015, the BWS partnered with researchers and consultants to assess projected climate change impacts on their infrastructure and to identify vulnerabilities over the next 20 to 70 years using a scenario planning approach to consider a range of plausible future climate and socioeconomic conditions. The vulnerability assessment considers extreme heat, coastal erosion, flooding (from wave overwash, sunny-day groundwater rise, and storms), annual and seasonal drought patterns, and changes in groundwater recharge impacts. As a project outcome, the BWS will develop a prioritized set of adaptive actions to minimize the range of climate impacts, including urgent capital improvements and updates to engineering standards.⁷⁹

Key Message 2

Terrestrial Ecosystems, Ecosystem Services, and Biodiversity

Pacific island ecosystems are notable for the high percentage of species found only in the region, and their biodiversity is both an important cultural resource for island people and a source of economic revenue through tourism. Terrestrial habitats and the goods and services they provide are threatened by rising temperatures, changes in rainfall, increased storminess, and land-use change. These changes promote the spread of invasive species and reduce the ability of habitats to support protected species and sustain human communities. Some species are expected to become extinct and others to decline to the point of requiring protection and costly management.

Island landscapes and climates differ dramatically over short distances, producing a wide variety of ecological habitats and profoundly influencing the abundance and distribution of organisms, many of which have evolved to live in very specific environments and in close association with other species. Invasive species, landscape change, habitat alteration, and reduced resilience have resulted in extinctions and diminished ecosystem function (see Ch. 7: Ecosystems, KM 1).

The Hawaiian Islands illustrate the challenges the broader Pacific region is facing. Ninety percent of the terrestrial species native to Hawai'i are endemic (unique to the region). New, and potentially invasive, species are arriving much more frequently than in the past.^{80,81} Hawai'i is home to 31% of the Nation's plants and animals listed as threatened or endangered, and less than half of the landscape on the islands is still dominated by native plants.⁸² A similar picture describes most of the USAPI, as well. For example, Guam is well known for the decimation of its birds by the accidental introduction of the brown tree snake.

Nesting seabirds, turtles and seals, and coastal plants in low-lying areas are expected to experience some of the most severe impacts of sea level rise.⁸³ As detailed in the following section, rising sea levels will both directly inundate areas near shorelines and cause low-lying areas to flood due to the upward displacement of shallow aquifers. Rising sea levels also increase the tendency of large waves to wash inland and flood areas with saltwater, making the soil unsuitable for many plants and contaminating the underlying aquifer so that the water is not fit for drinking or crop irrigation.

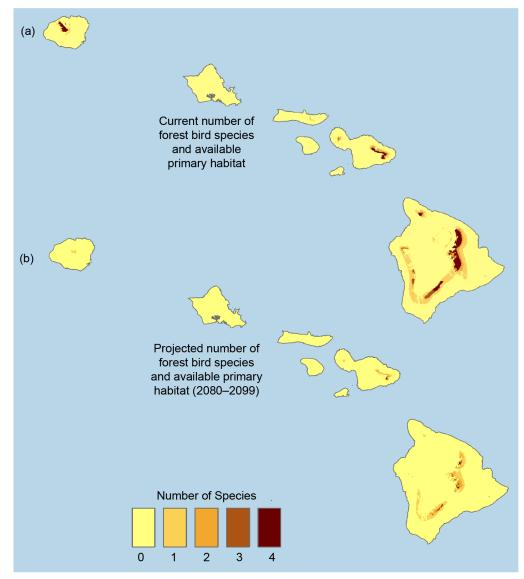
Atolls are projected to be inundated, impacting existing on-island ecosystems.18 Atoll communities that depend on subsistence agriculture already experience loss of arable land for food crops such as taro and breadfruit,⁷⁰ along with the degradation of aquifers from sea level variability and extreme weather. Without dramatic adaptation steps, the challenges of sea level rise will likely make it impossible for some atolls to support permanent human residence. Wildlife that relies on coastal habitats will likely also be severely impacted. More than half of the global populations of several seabird species nest in the atolls and low islands of Northwestern Hawaiian Islands. In addition to the direct impact from the loss and degradation of habitat, Key Message 4 describes how these species are at risk from changes in prey availability and increasing land surface temperatures.84

On many Pacific islands, native mangroves are highly productive coastal resources that provide a number of ecosystem services, including storm protection and food and building materials for Indigenous and local communities. Mangroves also serve as fish nursery areas, trap land-based sediment that would otherwise flow to coral reefs,⁸⁵ and provide habitat for many species. They are important reservoirs of organic carbon, providing yet another ecosystem service.⁸⁶ Mangroves are already under threat from coastal development and logging. Climate change, particularly sea level rise, will likely add additional stress.^{87,88}

The planning and economic implications for biodiversity management are substantial. The main islands of Hawai'i have more than 1,000 native plant species,⁸⁹ and many of these are vulnerable to future climate shifts. Projections under a higher scenario (RCP 8.5) suggest that by the end of the century, the current distributions of more than 350 native species will no longer be in their optimal growing climate range.⁹⁰ For example, 18 of 29 native species studied within Hawai'i Volcanoes National Park are projected to shrink in range, such that most of the high-priority areas managed to protect biodiversity are projected to lose a majority of the studied native species.⁹¹ Approximately \$2 million is spent annually to manage these areas (dollar year not reported),⁹² so climate-driven changes in plant distribution would have significant consequences on the allocation of funds. A global analysis suggests that the displacement of native species would provide increased opportunities for the establishment and spread of invasive species and that biodiversity would decrease as a result.93,94

Throughout the Pacific, climate change will likely alter ecosystem services provided by agroforestry (the intentional integration of trees and shrubs into crop and animal farming systems to create environmental, economic, and social benefits). In American Sāmoa, the Republic of the Marshall Islands, and the Federated States of Micronesia, upland or inland forest services include substantial acreage in mixed agroforests (forests with various trees, lower shrubs, and row crops used for food, building, and cultural practices).^{95,96} Agroforest production is impacted by drought, flooding, soil and water salinization (increased salt content in low-lying areas), wind, disease, pests, and clearing for development.⁷⁰ Climate change is projected to exacerbate these impacts in complex patterns related to the stressors present in specific locations.

Increases in air temperature are projected to have severe negative impacts on the range of Hawaiian forest birds. Avian malaria currently threatens this iconic fauna except at high elevations, where lower temperatures prevent its spread. However, as temperatures rise, these high-elevation sites will become more suitable for malaria. Model projections suggest that even under moderate warming, 10 of 21 existing forest bird species across the state will lose more than 50% of their range by 2100 (Figure 27.7). Of those, 3 are expected to lose their entire ranges and 3 others are expected to lose more than 90% of their ranges,^{43,97} making them of high concern for extinction.



Hawaiian Forest Bird Species

Figure 27.7: The figure shows the number of native Hawaiian forest bird species based on model results for (a) current and (b) future climate conditions. The future conditions are for the year 2100 using the middle-of-the-road scenario (SRES A1B). These projections include 10 species that represent the most rare and endangered native forest birds in Hawai'i. The number of these species and their available habitat are projected to be drastically reduced by 2100. Sources: adapted from Fortini et al. 2015⁴³ (<u>CC BY 4.0</u>).

Streams on U.S. Pacific Islands are also home to native fauna that are unique and typically restricted to specific island groups such as the Mariana, Sāmoan, and Hawaiian archipelagos. A model of streamflow and habitat on the Island of Maui suggests that physical habitat for stream animals will decrease by as much as 26% in some streams under a higher scenario (RCP8.5), but the overall forecast is for habitat changes of less than 5% by 2100.98 Throughout Hawai'i, elevated stream water temperatures from urbanization and a warming climate will likely reduce available habitat for temperature-sensitive species. Additionally, the larvae of native Hawaiian stream animals develop in the ocean, and exposure to ocean acidification puts them at risk of physiochemical changes resulting in lower reproductive success.99

Adaptation. Adapting to the impacts of climate change on terrestrial ecosystems is challenging. Management measures can take years to design and fund. Currently, understanding specific impacts of climate change on a particular ecosystem is confounded by other stressors (such as land development and invasive species) and clouded by a lack of precision in forecasting how sea level, rainfall, and air temperatures will change at the ecosystem or habitat level. A recent report summarizes both vulnerabilities and potential adaptations across all Hawaiian Islands and ecosystem types.¹⁰⁰ Through research and collaboration with Indigenous communities and land managers, ecosystem resilience to climate change can be enhanced and the most severe climate change effects on biodiversity decreased.¹⁰¹ Many Pacific island communities view the protection and management of native biodiversity as ways to reduce climate change impacts. For example, a watershed model of the windward side of Hawai'i Island suggested that control of an invasive tree with high water demand would partially offset decreases in streamflow that might be caused by a drier climate.⁴⁴ In

another example, resource managers are now keenly aware that climate change represents a serious long-term threat to Hawaiian forest birds. As a result, discussions involving multiple federal, state, and nongovernmental organization stakeholders are underway regarding a range of management responses, such as shifting protected areas, landscape-level control of avian malaria, and captive breeding and propagation. Some of these discussions are focused on adaptation to many aspects of climate change, whereas others address the broad range of threats to Hawaiian forest birds. Preparedness and planning can strengthen the resilience of native species and ecosystems to drought, wildfire, and storm damage, which will help them to avoid extinction due to climate change.

Key Message 3

Coastal Communities and Systems

The majority of Pacific island communities are confined to a narrow band of land within a few feet of sea level. Sea level rise is now beginning to threaten critical assets such as ecosystems, cultural sites and practices, economies, housing and energy, transportation, and other forms of infrastructure. By 2100, increases of 1-4 feet in global sea level are very likely, with even higher levels than the global average in the U.S.-Affiliated Pacific Islands. This would threaten the food and freshwater supply of Pacific island populations and jeopardize their continued sustainability and resilience. As sea level rise is projected to accelerate strongly after mid-century, adaptation strategies that are implemented sooner can better prepare communities and infrastructure for the most severe impacts.

27 | Hawai'i and U.S.-Affiliated Pacific Islands

The rate of global average sea level rise has accelerated^{102,103} and has become very damaging in the region (Figure 27.8). Impacts include coastal erosion,^{7,8} episodic flooding,^{9,10} permanent inundation,¹¹ heightened exposure to marine hazards,¹² and saltwater intrusion to surface water and groundwater systems.^{13,14} Already apparent on many shorelines, these problems endanger human communities by negatively impacting basic societal needs, such as food and freshwater availability, housing, energy and transportation infrastructure, and access to government services.¹⁰⁴ Sea level could rise by as much as 1 foot by 2050 and by as much as 4 feet by 2100. Emerging science suggests that, for the Extreme sea level rise scenario, sea level rise of more than 8 feet by 2100 is physically possible. It is extremely likely that sea level rise will continue beyond 2100.^{17,105}

Communities in Hawai'i and the USAPI typically live in low-lying settings clustered around the coastal zone. Whether on high volcanic islands or low reef islands (atolls), exposure to marine hazards and dependency on global trade mean escalating vulnerability to climate change (Ch. 16: International, KM 1).¹⁸

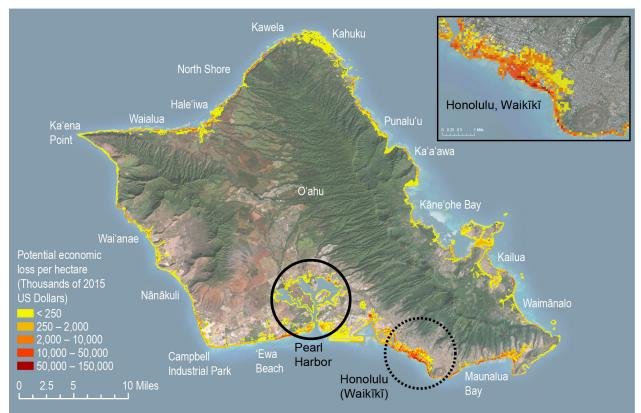


Roadways Flood Periodically on O'ahu

Figure 27.8: The photo shows North Shore, O'ahu, in the winter of 2016. Episodic flooding in the Pacific Islands will increase as sea level rises. Photo credit: Steven Businger.

Until recently, global sea level rise of about 3 feet by the end of the century was considered a worst-case scenario, becoming more likely without reductions in global greenhouse gas emissions.¹⁰⁶ However, new understanding about melting in Antarctica,^{107,108,109} Greenland,¹¹⁰ and alpine ice systems;¹¹¹ the rate of ocean heating;^{112,113} and historical sea level trends¹⁰³ indicates that it is physically possible to see more than double this amount this century (see Ch. 2: Climate, KM 4).^{17,114}

The Intermediate sea level rise scenario predicts up to 3.2 feet of global sea level rise by 2100; however, recent observations and projections suggest that this magnitude of sea level rise is possible as early as 2060 in a worst-case scenario.¹⁷ Studies in Hawai'i show that the value of all structures and land projected to be flooded by 3.2 feet of sea level rise amounts to more than \$19 billion (in 2013 dollars; \$19.6 billion in 2015 dollars) statewide (Figure 27.9).⁴² Across the state, nearly 550 Hawaiian cultural sites would be flooded or eroded, 38 miles of major roads would be chronically flooded, and more than 6,500 structures and 25,800 acres of land located near the shoreline would be unusable or lost, resulting in approximately 20,000 displaced residents in need of homes.⁴²



Potential Economic Loss from Sea Level Rise, O'ahu, Hawai'i

Figure 27.9: This map highlights potential economic losses (in 2015 dollars) in the exposure area associated with 3.2 feet of sea level rise on the island of O'ahu, Hawai'i. Potential economic losses are estimated from impacts to land and residential and commercial infrastructure. Highly impacted areas at risk of large economic losses include the U.S. Pacific Command and military infrastructure concentrated in Pearl Harbor (black circle) and the vulnerable tourist areas surrounding Waikīkī (dashed black circle). Source: adapted by Tetra Tech Inc. from the Hawai'i Climate Change Mitigation and Adaptation Commission 2017.⁴²

Owing to global gravitational effects, sea level rise will disproportionately affect the tropical Pacific¹⁵ and potentially exceed the global average.¹⁶ This, plus sea level variability internal to the Pacific Basin (see Figure 27.3), means that parts of the region are likely to experience the highest rates of sea level rise on the planet.¹¹⁵ Scientific understanding of the timing and magnitude of future global sea level rise continues to improve,^{116,117} making regular updates of management plans and engineering codes an important activity for island communities.

Because of accelerating sea level rise, coastal communities are projected to experience saltwater intrusion of aquifers and agricultural resources. As sea level rise continues in coming decades, freshwater sources will become increasingly at risk in communities dependent on restricted groundwater supplies.⁶⁹ Saltwater intrusion, which is amplified by climate variability and changing precipitation patterns (see Key Message 1),¹² is difficult to prevent, and, once damaged, water and food resources are challenging to restore.¹³

Future changes in global and regional precipitation vary among current climate models,^{34,35,118} but the potential for changes in precipitation and the projected impacts of saltwater intrusion cast uncertainty over the sustainability of freshwater resources throughout the region. Because many island groups are very isolated, severe drought punctuated by saltwater intrusion can displace communities and produce feedback effects, such as failure of cultural, health, education, and economic systems (Ch. 17: Complex Systems).¹¹⁹ However, strategic planning for the inevitability of these events can greatly reduce their impact.

In many areas, Pacific island coastal populations already exist on the edge of sustainability. Urban areas typically cluster around port facilities, as nearly all Pacific communities are tied to goods and services delivered by cargo ships. As the world's most isolated chain of islands, Hawai'i imports nearly 90% of its food at a cost of more than \$3 billion per year (in 2004–2005 dollars),¹²⁰ resulting in government programs focused on food security.¹²¹ Without adaptation measures, the additional stress on sustainable practices related to sea level rise is likely to drive islanders to leave the region and make new homes in less threatened locations (see Key Message 6 and Case Study "Bridging Climate Science and Traditional Culture").¹²²

Away from urban areas, many island communities rely on food gathered from the ocean and land. Populations on remote reef islands throughout Micronesia depend on water, food, and medical assistance that are often in question and are a source of persistent community stress. Extreme water levels accompanied by high waves have swept over remote atoll communities and destroyed taro patches, contaminated fragile aquifer systems, and deeply eroded island shores.^{9,10,58}

In 2007, extreme tides coupled with high waves flooded the Federated States of Micronesia and triggered a national emergency. Food, water, and medical supplies had to be immediately delivered to dozens of communities in widely distributed locations to prevent famine (see Key Message 1) (see also Ch. 14: Human Health, KM 1).⁵⁷ It is likely that events of this type will increase in frequency as sea level rise accelerates in the future.

Rising sea surface temperatures are shifting the location of fisheries (Ch. 9: Oceans, KM 2).¹²³ Ocean warming ¹²⁴ and acidification,^{125,126} coupled with damaging watershed¹²⁷ and reef practices,¹²⁸ converge on island shores to increasingly limit the food resources that can be gathered from the sea (see Key Message 4).¹²⁹ Growing exposure to coastal hazards, such as storm surges,¹³⁰ compounds this threat to sustainability.

The Pacific Ocean is highly variable; fundamental characteristics of ENSO (see Box 27.1) appear to be changing.¹³¹ Both El Niño and La Niña episodes are projected to increase in frequency and magnitude as the world warms.^{3,52} Patterns of variability are complex,^{132,133} and as climate changes over the long term, the oceanic and atmospheric forces that cause shorter-term climate variability (such as ENSO) also will be changing. Model projections indicate changing future wave conditions that will vary in complex ways spatially, by season, and with shoreline exposure and orientation.^{37,38,134} These changes will challenge community efforts to define adaptation plans and policies.

The 2015-2016 El Niño was a Pacific-wide event with widespread impacts.135 As warm water shifted from west to east, Palau, Yap, and other western Pacific communities experienced deep drought, requiring water rationing, as well as falling sea level that exposed shallow coral reefs.¹³⁶ In the central Pacific, Hawai'i experienced 11 days of record-setting rainfall that produced severe urban flooding,137 while American Sāmoa faced long-term dry conditions punctuated by episodic rain events. Honolulu experienced 24 days of record-setting heat that compelled the local energy utility to issue emergency public service announcements to curtail escalating air conditioning use that threatened the electrical grid (Ch. 4: Energy, KM 1).¹³⁸ Nine months of drought stressed local food production, and a record tropical cyclone season saw Hawai'i monitoring three simultaneous hurricanes at one point.139

There is great uncertainty about how Pacific variability occurring on shorter timescales (for example, El Niño and La Niña) will combine with multidecadal changes in temperature, waves, rainfall, and other physical factors. This variability affects sea level extremes, which are likely to become more frequent this century,^{4,12} along with changes in precipitation,¹⁴⁰ ocean temperature,¹¹³ and winds.¹⁴¹ These, in turn, drive difficult-to-forecast stressors that challenge the sustainability of coastal communities.

To date, tropical cyclone frequency and intensity have not been observed to change in the region of the USAPI. Trade winds and monsoon wind characteristics are expected to change in the future, but projections for specific geographic locations are unclear.¹⁴² Under scenarios with more warming (for example, SRES A1B),143 wind speeds are projected to decrease in the western Pacific and increase in the South Pacific;¹⁴² central Pacific tropical cyclone frequency and intensity are expected to increase;^{40,142} and in the western and South Pacific, tropical cyclone frequency is projected to decrease, while cyclone intensity is projected to increase.¹⁴² Combined with continued accelerations in sea level rise, storm surge associated with a tropical cyclone has the potential to deliver a profound shock to a community beyond any ability to meaningfully recover.

Adaptation. Despite these threats, many Pacific communities are growing more resilient with renewed focus on conservation,¹⁴⁴ sustainably managing natural resources,¹⁴⁵ adapting to climate change,¹⁴⁶ and building more resilient systems.¹⁴⁷ Pacific island governments are taking steps to anticipate marine flooding (securing food and water resources) and doing so in the context of environmental conservation. Islanders throughout the USAPI are committing to demonstrate climate leadership, identifying sector vulnerabilities, and calling on their international partners to support their implementation of climate change resilience and adaptation actions.^{55,148,149,150,151,152}

Key Message 4

Oceans and Marine Resources

Fisheries, coral reefs, and the livelihoods they support are threatened by higher ocean temperatures and ocean acidification. Widespread coral reef bleaching and mortality have been occurring more frequently, and by mid-century these events are projected to occur annually, especially if current trends in emissions continue. Bleaching and acidification will result in loss of reef structure, leading to lower fisheries yields and loss of coastal protection and habitat. Declines in oceanic fishery productivity of up to 15% and 50% of current levels are projected by mid-century and 2100, respectively, under the higher scenario (RCP8.5).

The ocean around Hawai'i and the USAPI supports highly diverse marine ecosystems that provide critical ecosystem services.¹²³ Coral reef ecosystems are vitally important for local subsistence, tourism, and coastal protection. The pelagic (open ocean) ecosystem supports protected species, including sea turtles, sea birds, and marine mammals, as well as economically valuable fisheries for tunas and other pelagic fishes. In Hawai'i, for example, coral reefs inject an estimated \$364 million in goods and services annually (in 2001 dollars) into the local economy,¹⁹ while the landings from the pelagic longline fisheries are worth over \$100 million annually (in 2012–2013 dollars).¹⁵³

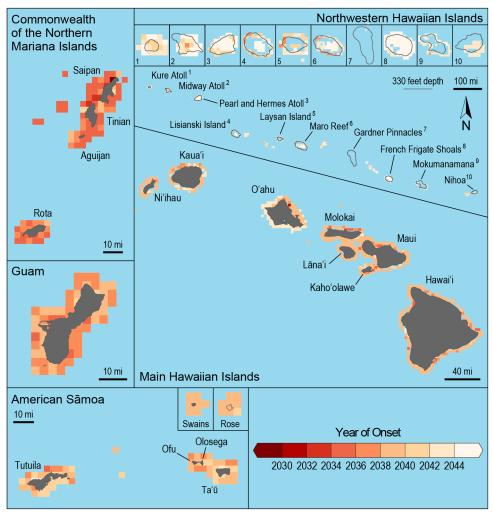
Climate change is already being observed in the Pacific Ocean. Sea surface temperatures and ocean pH, an indicator of acidity, are now beyond levels seen in the instrument record.¹⁵⁴ Additionally, oxygen levels in the subtropical Pacific have been declining over the past five decades, negatively impacting fishes that draw oxygen from the water.¹⁵⁵ Impacts from sea level rise on coastal habitats and infrastructure have already occurred in the region, and the rate of sea level rise is projected to accelerate (see Key Message 3).

Widespread coral bleaching and mortality occurred during the summers of 2014 and 2015 in Hawai'i and during 2013, 2014, and 2016 in Guam and the Commonwealth of the Northern Mariana Islands. Impacts varied by location and species, but the 2015 bleaching event resulted in an average mortality of 50% of the coral cover in western Hawai'i.⁴⁵ Coral losses exceeded 90% at the remote and pristine equatorial reef of Jarvis Island.¹⁵⁶In response to the prolonged and widespread bleaching, the State of Hawai'i convened an expert working group to generate management recommendations to promote reef recovery.¹⁵⁷

Under projected warming of approximately 0.5°F per decade, coral reefs will experience annual bleaching beginning in about 2035 in the Mariana Archipelago, in about 2040 in American Sāmoa and the Hawaiian Islands, and in about 2045 at other equatorial reefs (Figure 27.10).⁴⁶ Warming reductions on the order of the aims of the 2015 Paris Agreement are projected to delay the onset of annual severe bleaching by 11 years on average.⁴⁶ Because some coral species are more resilient to thermal stress than others, low levels of thermal stress are expected to only alter the types of corals present. However, at high levels of thermal stress, most coral species experience some bleaching and mortality.¹⁵⁸ Ocean acidification reduces the ability of corals to build and maintain reefs,^{125,159} while land-based nutrient input can substantially exacerbate acidification and reef erosion.¹⁶⁰ Under the higher scenario (RCP8.5), by the end of the century, virtually all coral reefs are projected to experience an ocean acidification level that will severely compromise their ability to grow.^{125,161} Loss of coral reef structure results in a decline in fish

abundance and biodiversity, negatively impacting tourism, fisheries, and coastal protection.¹²³ In the Hawaiian Archipelago under the higher scenario (RCP8.5), coral reef cover is projected to decline from the present level of 38% to 11% in 2050 and to less than 1% by the end of the century. This coral reef loss is projected to result in a total economic loss of \$1.3 billion per year in 2050 (in 2015 dollars, undiscounted) and \$1.9 billion per year in 2090 (in 2015 dollars, undiscounted). In 2090, the lower scenario (RCP4.5) would avoid 16% of coral cover loss and \$470 million in damages per year (in 2015 dollars, undiscounted) compared to the higher scenario (RCP8.5).¹⁶² In the central and western Pacific, coral reef cover is projected to decline

by 2050 from a present-day average of 40% to 10%–20%, and coral reef fish production is expected to decline by 20% under a high emissions scenario (SRES A2).¹²³ Declines in maximum catch potential exceeding 50% from late-20th century levels under the higher scenario are projected by 2100 for the exclusive economic zones (EEZs) of most islands in the central and western Pacific.¹⁶³ A key uncertainty is the extent to which corals can develop resilience to the rapidly changing ocean conditions.^{164,165} Changing ocean temperature and acidification will impact many other organisms that will likely alter the functioning of marine ecosystems.



Projected Onset of Annual Severe Coral Reef Bleaching

Figure 27.10: The figure shows the years when severe coral bleaching is projected to occur annually in the Hawai'i and U.S.-Affiliated Pacific Islands region under a higher scenario (RCP8.5). Darker colors indicate earlier projected onset of coral bleaching. Under projected warming of approximately 0.5°F per decade, all nearshore coral reefs in the region will experience annual bleaching before 2050. Source: NOAA.

Mangroves provide coastal protection and nursery habitat for fishes and, in some cases, protect coral reefs from sediment and enhance the density of coral reef fishes.¹⁶⁶ Sea level rise has caused the loss of mangrove areas at sites in American Sāmoa⁸⁷ and is projected to further reduce mangrove area in the Pacific Islands region by 2100.^{87,88}

In the open ocean, warming is projected to reduce the mixing of deep nutrients into the surface zone. Under the higher scenario (RCP8.5), increasing temperatures and declining nutrients are projected to reduce tuna and billfish species' richness and abundance in the central and western Pacific Ocean, resulting in declines in maximum fisheries yields by 2%–5% per decade.^{129,167,168,169} Climate change is also projected to result in overall smaller fish sizes, further adding to the fishing impact (Ch. 9: Oceans, KM 2).¹⁷⁰

Tuna habitat in the equatorial region is projected to shift eastward with changing temperatures, so that by the end of the century the availability of skipjack tuna within the EEZs of Micronesian countries will likely be 10%–40% lower than current levels.¹²³

On low-lying islands and atolls, sea level rise is projected to result in the loss of resting and nesting habitat for sea birds and sea turtles and the loss of beach and pupping habitat for Hawaiian monk seals. Modeling exercises that take wave height into account project much greater habitat flooding than sea level rise alone would suggest.^{18,38,171} For example, sea level rise of about 6 feet combined with both storm wave run-up and concurrent groundwater rise is projected to wash out 60% of the albatross nests across the U.S. Marine National Monuments each breeding season.⁸³

Adaptation. Management actions that remove other stressors on corals (such as those recommended in Hawai'i, Guam, and the Commonwealth of the Northern Mariana Islands after the recent bleaching events) have been proposed as strategies to enhance the resilience of corals to moderate levels of thermal stress and to aid their recovery.¹⁵⁷ However, experience from the 2016 extreme bleaching on the Great Barrier Reef found that water quality and fishing pressure had minimal effect on the unprecedented bleaching, suggesting that local reef protection measures afford little or no defense against extreme heat.¹⁵⁸ This suggests that more active intervention is necessary, such as incorporating assisted evolution and selectively breeding corals, to enhance their resilience to rapidly rising ocean temperatures and acidification,¹⁷² as is being tested in Hawai'i. In the case of the pelagic ecosystem, fishing and climate change work together to reduce the abundance of tunas and billfishes targeted by the fishery.^{170,173} Thus, an ecosystem-based approach to international management of open ocean fisheries in the Pacific that incorporates climate-informed catch limits is expected to produce more realistic future harvest levels and enhance ecosystem resilience.20 Lastly, relocations of seabirds to nesting sites on higher islands have been proposed to mitigate lost nesting habitat on low-lying islands and atolls.83

Key Message 5

Indigenous Communities and Knowledge

Indigenous peoples of the Pacific are threatened by rising sea levels, diminishing freshwater availability, and shifting ecosystem services. These changes imperil communities' health, well-being, and modern livelihoods, as well as their familial relationships with lands, territories, and resources. Built on observations of climatic changes over time, the transmission and protection of traditional knowledge and practices, especially via the central role played by Indigenous women, are intergenerational, place-based, localized, and vital for ongoing adaptation and survival.

Indigenous communities of the Pacific have an inseparable connection to and derive their sense of identity from the lands, territories, and resources of their islands. This connection is traditionally documented in genealogical chants and stories transmitted through oral history.¹⁴⁶ The rich cultural heritage of Pacific island communities comprises spiritual, relational, and ancestral interconnectedness with the environment¹⁷⁴ and provides land security, water and energy security, livelihood security, habitat security,¹⁷⁵ and cultural food security.¹⁷⁶ Climate change threatens this familial relationship with ancestral resources¹⁷⁷ and is disrupting the continuity that is required for the health and well-being of these communities (this experience is common to many tribal and Indigenous communities across the United States) (see Ch. 15: Tribes, KM 2).^{176,177}

Sea level rise imperils Indigenous communities of the Pacific. The sea that surrounds Pacific island communities continues to rise at a rate faster than the global average,¹¹⁵ with documented impacts on agriculture, coastal infrastructure, food security, livelihoods, and disaster management in the Republic of Palau¹⁴⁹ and the Republic of the Marshall Islands.¹⁴⁷

In Hawai'i, sea level rise impacts on traditional and customary practices (including fishpond maintenance, cultivation of salt, and gathering from the nearshore fisheries) have been observed (Figure 27.11).¹⁷⁷ Since 2014, Indigenous practitioners have had limited access to the land where salt is traditionally cultivated and harvested due to flooding and sea level rise. Detachment from traditional lands has a negative effect on the spiritual and mental health of the people (Ch. 14: Human Health, KM 1; Ch. 15 Tribes, KM 2).¹⁷⁶



Salt Cultivation on Kaua'i

Figure 27.11: Flooding on the island of Kaua'i, Hawai'i, impacts the cultural practice of pa'akai (salt) cultivation. Photo credit: Malia Nobrega-Olivera.

Case Study: Bridging Climate Science and Traditional Culture

To identify adaptive management strategies for Molokai's loko i'a (fishponds) built in the 15th century, the nonprofit Ka Honua Momona's fishpond restoration project gathered Hawai'i's climate scientists, Molokai's traditional fishpond managers, and other resource managers to share knowledge from different knowledge systems (Figure 27.12). Loko i'a are unique and efficient forms of aquaculture that cultivate pua (baby fish) and support the natural migration patterns over the life of the fish. The lens of the ahupua'a (the watershed, extending from the uplands to the sea) was an important framework for this project. Sea level rise, surface water runoff, and saltwater intrusion into the freshwater springs are a few of the climate change impacts to which fishponds are vulnerable.¹⁷⁷ A key outcome of creating this collaborative model was strengthening relationships between diverse groups of people committed to responding to ecosystem changes and protecting cultural and natural resources.



Figure 27.12: Ka Honua Momona hosted Molokai's loko i'a managers, Hawai'i's climate scientists, and other resource managers in April 2015. Photo credit: Hau'oli Waiau.

Ocean acidification and drought, in combination with pollution and development, are negatively affecting fisheries and ecosystems (which are drivers of tourism), directly impacting the livelihood security of Pacific communities. For example, across all Pacific island countries and territories, industrial tuna fisheries account for half of all exports, 25,000 jobs, and 11% of economic production.¹⁷⁸ In Hawai'i, between 2011 and 2015, an annual average of 37,386 Native Hawaiians worked in tourism-intensive industries; based on the 2013 U.S. census, this number represents 12.5% of the Native Hawaiian population residing in Hawai'i. Climate change is impacting subsistence^{18,70,95,123,175} and cultural food security^{70,176} of Pacific island communities. Subsistence food security is essential for the survival of Indigenous peoples of the world and is valued socially, culturally, and spiritually.¹⁷⁵ Cultural food security refers to the provision of food that is a necessary part of a community's regular diet and sustains the connection with cultural and social practices and traditions.¹⁷⁶ Taro and fish are two examples of cultural foods important to the livelihoods of Pacific island communities and to economic development for the community and government.¹²³

In Hawai'i, climate change impacts, such as reduced streamflow, sea level rise, saltwater intrusion, and long periods of drought, threaten the ongoing cultivation of taro and other traditional crops.¹⁷⁷ Identifying and developing climate-resilient taro and other crops are critical for their continued existence.¹⁷⁹ In Yap, taro is a key element of the diet. Groundwater salinization has resulted in smaller corms (underground tubers), causing declines in harvest yield.¹⁸⁰ In American Sāmoa, the Republic of the Marshall Islands, and the Federated States of Micronesia, crops grown in mixed agroforests provide important sources of nutrition, meet subsistence needs, supplement household incomes through sales at local farmers' markets, and support commercial production.^{95,96} These crops include breadfruit, mango, and coconut as overstory components; citrus, coffee, cacao, kava, and betel nut as perennial components; and banana, yams, and taro. Climate change is expected to result in changes in farming methods and cultivars (Figure 27.13). Consequently, these changes will likely impact the relationship between communities and the land. These kinds of climate impacts lead to an increased dependence on imported food that is of little nutritional value.¹⁸¹ This is a public health concern for Hawai'i and the USAPI, as Indigenous Pacific Islanders have the highest

rates of obesity and chronic diseases, such as diabetes, in the region.¹⁸²

The rich body of traditional knowledge is place-based and localized²¹ and is useful in adaptation because it builds on intergenerational sharing of observations²² of changes in climate-related weather patterns, ocean phenomena, and phenology (the study of cyclic and seasonal natural phenomena, especially in relation to climate and plant and animal life). These observations, gathered over millennia, are useful in defining baselines and informing adaptive strategies.¹⁸³ Indigenous cultures are resilient, and their resilience has empowered Pacific island communities to survive several millennia on islands.¹⁸⁰ These communities have survived extreme events and responded to change through adaptive mechanisms based on traditional knowledge that has evolved over many generations.184

Women play a vital role in ensuring that adaptation planning and action in the Pacific draw on traditional knowledge and new technologies.¹⁸⁴ The role of women in Indigenous communities includes maintaining crop diversity as collectors, savers, and managers of seeds and thus enhancing livelihood security for the community.¹⁸⁵ Indigenous women are also central in teaching, practicing, protecting, and transmitting traditional knowledge and practices.185 Women have also been identified as a more vulnerable population to regional climate risks due to the role they have in terms of economic activities, safety, health, and their livelihoods.¹⁴⁷ For example, in Palau, as in the broader region, the central role of Indigenous women as lead project participants is key to the success of any project.

In Pacific island cultures, lunar calendars are tools used to identify baselines of an environment, track changes (kilo, in Hawaiian), and

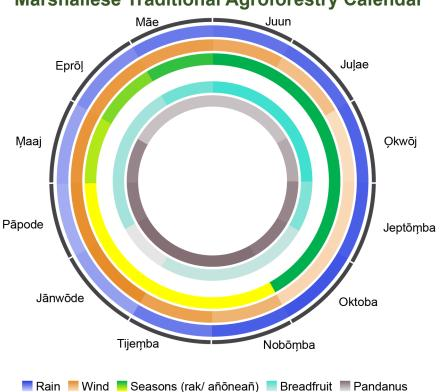


Crop Trials of Salt-Tolerant Taro Varieties

Figure 27.13: Taro trials are underway in Palau, with results so far indicating that three varieties have tolerance to saltwater. Photo credit: Malia Nobrega-Olivera.

record seasonality, migration patterns, and weather.¹⁸³ In Hawai'i, use of the traditional lunar calendar (kaulana mahina) and kilo in climate change adaptation assists communities with decision-making that allows for the best survival techniques.¹⁸³ In Mo'omomi, Molokai, an intact coastal sand dune ecosystem in the main Hawaiian Islands, kaulana mahina has proven to be a useful tool that has enhanced the resilience of this coastline.^{186,187} Similarly, a calendar for traditional Marshallese agroforestry crops recently was adapted to account for ENSO and climate conditions (see Figure 27.14).¹⁸⁸

Emerging issues for Indigenous communities of the Pacific include the resilience of marine-managed areas and climate-induced human migration from their traditional lands, territories, and resources. Marine-managed areas, such as those designated under the Micronesia Challenge and the Papahānaumokuākea Marine National Monument in Hawai'i, demonstrate a commitment by multiple partners to conserve marine resources. Over time, monitoring the ability of Indigenous peoples to continue to experience kinship and maintain traditional practices can help to preserve the cultural heritage associated with these protected areas. Documenting the kinds of governance structures or decision-making hierarchies created for their management can serve as a learning tool that can be shared with other island communities.



Marshallese Traditional Agroforestry Calendar

Figure 27.14: The Marshallese Traditional Agroforestry Calendar combines climate data and traditional season designations and knowledge about the harvest times of perennial crops throughout the year. Months are displayed in Marshallese on the outer ring, while inner rings show how wind and rain patterns and the harvest of two crops typically change throughout the year. The color gradients show the intensity of the harvest or the climate variable, with more intense colors representing larger amounts harvested or higher amounts of rain, for example, at various times. A web-based tool offers two versions, depending on the status of ENSO conditions. Source: adapted by Victor Garcia, Jr., from Friday et al. 2017.¹⁸⁸

Key Message 6

Cumulative Impacts and Adaptation

Climate change impacts in the Pacific Islands are expected to amplify existing risks and lead to compounding economic, environmental, social, and cultural costs. In some locations, climate change impacts on ecological and social systems are projected to result in severe disruptions to livelihoods that increase the risk of human conflict or compel the need for migration. Early interventions, already occurring in some places across the region, can prevent costly and lengthy rebuilding of communities and livelihoods and minimize displacement and relocation. Sectoral impacts act together to compound environmental, social, cultural, and economic costs. Pacific islands are particularly vulnerable to climate change impacts due to their exposure and isolation, small size, low elevation (in the case of atolls), and concentration of infrastructure and economy along the coasts. The interconnectedness of people in island communities and the interdependence between human activities and the natural environment¹¹⁹ mean that extreme events cause multiple, layered impacts, intensifying their effects (see Ch.17: Complex Systems). While each of these impacts presents challenges, when combined, the environmental, social, cultural, and economic impacts will have compounding costs. In addition, as some types of extreme events become more frequent, recovery from those events will prove increasingly difficult

for isolated, resource-challenged islands,¹⁸⁹ resulting in long-term declines in people's welfare.^{190,191}

Coastal flooding is a widely recognized threat to low-lying areas (see Key Message 3).7 Extreme sea level events-created by combinations of factors such as storm-generated waves, storm surges, king tides, and ENSO-related sea level changes (see Box 27.1), combined with ongoing sea level rise-pose multiple challenges to habitability; on atolls, they are a clear threat to communities' existence (Figures 27.15, 27.16, 27.17). In 2005, when Cyclone Percy hit the Northern Cook Islands, waves swept across the atoll from both the ocean and the lagoon sides. Fresh food supplies were destroyed due to saltwater intrusion into taro fields, 640 people were left homeless, and freshwater wells were polluted, posing a risk to public health. Saltwater contamination of the freshwater lenses lasted 11 months or longer.¹³ In Tokelau, Cyclone Percy scattered human waste, trash, and other debris into the ocean and across the island. Tokelau's three atolls lost most of their staple crops, while fish habitats were destroyed.¹⁹² The islands suffered beach erosion, and many live coral formations were covered by sand and debris. In addition, the storm damaged many of the hospitals, making treatment of the injured or displaced difficult.193 Lack of technology and resources limits small islands' ability to adapt to these complex threats. The cascading effects on infrastructure, health, food security, and the environment result in significant economic costs.^{194,195}

Sea level rise, the deterioration of coral reef and mangrove ecosystems (see Key Message 4), and the increased concentration of economic activity will make coastal areas more vulnerable to storms (see Key Message 3).¹⁹⁶ Pacific Islands already face underlying economic vulnerabilities and stresses caused by unsustainable development, such as the use of beaches for building materials that results in coastal erosion or the waste disposal on mangroves and reefs that undermines critical ecological functions. The compounding impacts of climate change put the long-term habitability of coral atolls at risk, introducing issues of sovereignty, human and national security,¹⁹⁷ and equity,^{198,199,200} a subject of discussion at the international level.

An increase in the incidence of vector-borne diseases such as malaria and dengue in the Pacific Islands has been linked to climate variability and is expected to increase further as a result of climate change (see Ch. 14: Human Health, KM 1).^{201,202} For example, in late 2013 and early 2014, Fiji experienced the largest outbreak of dengue in its history, with approximately 28,000 reported cases.²⁰³

Climate change impacts on ecological and social systems are already negatively affecting livelihoods^{204,205,206} and undermining human security.^{191,207} In some cases, changes in climate increase the risk of human conflict (see Ch. 16: International, KM 3).^{191,207,208} However, exactly how and when these changes can lead to conflict needs further study.²⁰⁸ Climate change poses a threat to human security through direct impacts on economies and livelihoods that aggravate the likelihood of conflict and risk social well-being.²⁰⁹ For example, climate change puts ongoing disputes over freshwater in Hawai'i at risk of intensifying in the absence of policy tools to help resolve conflicts.²³ Human conflict in the Asia Pacific region is expected to increase as unequal resource distribution combines with climate impacts to affect communities that are heavily dependent on agriculture, forestry, and fishing industries.210



Flooding in Kosrae

Figure 27.15: A combination of heavy rain, exceptionally high tides, and waves caused flooding in Kosrae, the Federated States of Micronesia, in February 2017. Photo credit: Delia Sigrah.



Reservoirs in the Marshall Islands

Figure 27.16: A series of reservoirs that provide the main water supply on Majuro Atoll in the Republic of the Marshall Islands are filled with runoff from the Majuro airport runway. The water supply is vulnerable to drought and saltwater overwash from both the lagoon and ocean (pictured). Photo credit: Majuro Water and Sewer Company.



A Marshall Islands Storm

Figure 27.17: An unseasonable storm hit the Marshall Islands on July 3rd, 2015. Storms this strong historically have been rare in the Marshall Islands, but the frequency of the most intense of these storms is projected to increase in the western North Pacific in the future. Photo credit: Marshall Islands Journal.

Climate change is already contributing to migration of individuals and communities.^{211,212} In March 2015, Marshall Islands Bikinian people gathered to discuss resettlement because of increased flooding from high tides and storms that was making the atoll of Kili uninhabitable (see Case Study "Understanding the Effect of Climate Change on the Migration of Marshallese Islanders").²¹³

Climate change induced community relocation, a recognized adaptation measure, results in disruption to society–land relationships and loss of community identity.²¹⁴ Resettlement has resulted in people facing landlessness, homelessness, unemployment, social marginalization, food insecurity, and increased levels of disease.¹²²

Inaction to address climate-related hazards is projected to lead to high economic costs that are preventable.²⁰⁵ Remote island communities that are unprepared for extreme events would face disruptions of goods and services that threaten lives and livelihoods. Rebuilding is expensive and lengthy.^{13,218,219,220} Further, due to the special connections Indigenous people have to ancestral lands and territories, any loss of these resources is a cultural loss (see Key Message 5).²²¹

Case Study: Understanding the Effect of Climate Change on the Migration of Marshallese Islanders

As one of the lowest-lying island nation-states in the world, the Republic of the Marshall Islands (RMI) is acutely vulnerable to sea level rise, flooding, and the associated intrusion of saltwater into crucial freshwater supplies, traditional agriculture, and forestry. The number of Marshallese residing in the United States (excluding the U.S. Territories and Freely Associated States) has rapidly risen over the past decade, from 7,000 in 2000 to 22,000 in 2010,²¹⁵ which is equal to over 40% of RMI's current total population. There is also substantial internal migration, predominantly from outer islands to the main atoll of Majuro.^{216,217} Whether migration is a potentially successful adaptation strategy is unknown. The factors triggering human migration are complex and often intertwined, making it difficult to pinpoint and address specific causes.

Decision-makers in both the RMI and the United States—for example, those who design policy related to immigrant access to services—need information to better understand the factors contributing to current migration and to anticipate possible future impacts of climate change on human migration. A current research project is studying the multiple reasons for Marshallese migration and its effects on migrants themselves and on the communities they are coming from and going to.

Early intervention, occurring already in some places across the region, can prevent costly and lengthy rebuilding of communities and livelihoods and minimize displacement and relocation (see Ch. 28: Adaptation, KM 4). Early intervention includes taking steps now to protect infrastructure, as is being done by the Honolulu Board of Water Supply (see Case Study "Planning for Climate Impacts on Infrastructure"), such as redesigning areas to allow for periodic inundation and flooding, reverting natural areas to facilitate a return to original drainage patterns, and building social networks to take immediate actions and plan future responses.²²² Policymakers prefer approaches that are low cost, yield benefits even in the absence of climate change, are reversible and flexible, and build safety margins into new investments to accommodate uncertain future changes.¹⁹⁶ Examples of safety margins include more climate-adapted housing, provisions to expand rainwater storage capacity in water tanks, reverse osmosis capabilities for removing salt from water (Figure 27.4), development of saline-tolerant crop varieties (Figure 27.13), and implementation of more effective early

warning systems for typhoons, king tides, and coastal storms.

Across the region, groups are coming together to minimize damage and disruption from coastal flooding and inundation, as well as other climate-related impacts. In some cases, the focus is on taking preventive measures to remove exposure to hazards, rather than focusing on protection and impact reduction (for example, through relocation or increased protection of threatened infrastructure). On Kosrae, the Federated States of Micronesia, for example, the Kosrae Island Resource Management Authority has laid out a strategy to redirect development inland (such as repositioning the main access road away from the shoreline to higher ground).⁷

Social cohesion is already strong in many communities in the region, making it possible to work together to take action. Stakeholders representing academia, resource managers, and government came together across the State of Hawai'i to summarize ecosystemspecific vulnerabilities and prioritize potential adaptations at the island scale.¹⁰⁰ In Molokai, a community-led effort is underway to prepare traditional fishponds for climate change (see Case Study "Bridging Climate Science and Traditional Culture"). One of the core benefits of this effort is the strengthening of relationships between the diverse people who will benefit from collaborating to address future climate change impacts on the island.

Where successful, early intervention can lower economic, environmental, social, and cultural costs and reduce or prevent conflict and displacement from ancestral land and resources.

Acknowledgments

Technical Contributors

Malia Akutagawa

University of Hawai'i at Mānoa, Hawai'inuiākea School of Hawaiian Knowledge, Kamakakūokalani Center for Hawaiian Studies, William S. Richardson School of Law, Ka Huli Ao Center for Excellence in Native Hawaiian Law

Rosie Alegado

University of Hawai'i at Mānoa, Department of Oceanography, UH Sea Grant

Tiffany Anderson University of Hawai'i at Mānoa, Geology and Geophysics

Patrick Barnard U.S. Geological Survey–Santa Cruz

Rusty Brainard NOAA Pacific Islands Fisheries Science Center

Laura Brewington East-West Center, Pacific RISA

Jeff Burgett Pacific Islands Climate Change Cooperative

Rashed Chowdhury NOAA Pacific ENSO Applications Climate Center

Makena Coffman

University of Hawai'i at Mānoa, Urban and Regional Planning

Chris Conger Sea Engineering, Inc.

Kitty Courtney Tetra Tech, Inc.

Stanton Enomoto

Pacific Islands Climate Change Cooperative

Patricia Fifita University of Hawai'i Pacific Islands Climate Change Cooperative

Lucas Fortini USGS Pacific Island Ecosystems Research Center

Abby Frazier USDA Forest Service

Kathleen Stearns Friday USDA Forest Service, Institute of Pacific Islands Forestry

Neal Fujii State of Hawai'i Commission on Water Resource Management

Ruth Gates University of Hawai'i at Mānoa, School of Ocean and Earth Science and Technology

Christian Giardina USDA Forest Service, Institute of Pacific Islands Forestry

Scott Glenn State of Hawai'i Department of Health, Office of Environmental Quality Control

Matt Gonser University of Hawai'i Sea Grant

Jamie Gove NOAA Pacific Islands Fisheries Science Center

Robbie Greene CNMI Bureau of Environmental and Coastal Quality

27 | Hawai'i and U.S.-Affiliated Pacific Islands

Shellie Habel University of Hawai'i at Mānoa, School of Ocean and Earth Science and Technology

Justin Hospital NOAA Pacific Islands Fisheries Science Center

Darcy Hu National Park Service

Jim Jacobi U.S. Geological Survey

Krista Jaspers East-West Center, Pacific RISA

Todd Jones NOAA Pacific Islands Fisheries Science Center

Charles Ka'ai'ai Western Pacific Regional Fishery Management Council

Lauren Kapono NOAA Papahānaumokuākea Marine National Monument

Hi'ilei Kawelo Paepae O He'eia

Benton Keali'i Pang U.S. Fish and Wildlife Service

Karl Kim University of Hawai'i, National Disaster Preparedness Training Center

Jeremy Kimura State of Hawai'i Commission on Water Resource Management

Romina King University of Guam and Pacific Islands Climate Adaptation Science Center

Randy Kosaki National Oceanic and Atmospheric Administration

Michael Kruk ERT, Inc. Mark Lander University of Guam, Water and Environmental Research Institute

Leah Laramee State of Hawai'i Department of Land and Natural Resources

Noelani Lee Ka Honua Momona

Sam Lemmo State of Hawai'i Department of Land and Natural Resources, Interagency Climate Adaptation Committee

Rhonda Loh Hawai'i Volcanoes National Park

Richard MacKenzie USDA Forest Service, Institute of Pacific Islands Forestry

John Marra National Oceanic and Atmospheric Administration

Xavier Matsutaro Republic of Palau, Office of Climate Change

Marie McKenzie Pacific Islands Climate Change Cooperative

Mark Merrifield University of Hawaiʻi at Mānoa

Wendy Miles Pacific Islands Climate Change Cooperative

Lenore Ohye State of Hawai'i Commission on Water Resource Management

Kirsten Oleson University of Hawaiʻi at Mānoa

Tom Oliver University of Hawai'i at Mānoa, Joint Institute for Marine and Atmospheric Research

Tara Owens University of Hawai'i Sea Grant

27 | Hawai'i and U.S.-Affiliated Pacific Islands

Jessica Podoski U.S. Army Corps of Engineers—Fort Shafter

Dan Polhemus U.S. Fish and Wildlife Service

Kalani Quiocho NOAA Papahānaumokuākea Marine National Monument

Robert Richmond University of Hawai'i, Kewalo Marine Lab

Joby Rohrer Oʻahu Army Natural Resources

Fatima Sauafea-Le'au National Oceanic and Atmospheric Administration— American Sāmoa

Afsheen Siddiqi State of Hawai'i Department of Land and Natural Resources

Irene Sprecher State of Hawai'i, Department of Land and Natural Resources

Joshua Stanbro City and County of Honolulu Office of Climate Change, Sustainability and Resiliency

Mark Stege The Nature Conservancy–Majuro

Curt Storlazzi U.S. Geological Survey–Santa Cruz

William V. Sweet National Oceanic and Atmospheric Administration

Kelley Tagarino University of Hawai'i Sea Grant

Jean Tanimoto National Oceanic and Atmospheric Administration

Bill Thomas NOAA Office for Coastal Management Phil Thompson University of Hawai'i at Mānoa, Oceanography

Mililani Trask Indigenous Consultants, LLC

Barry Usagawa Honolulu Board of Water Supply

Kees van der Geest United Nations University, Institute for Environment and Human Security

Adam Vorsino U.S. Fish and Wildlife Service

Richard Wallsgrove Blue Planet Foundation

Matt Widlansky University of Hawai'i, Sea Level Center

Phoebe Woodworth-Jefcoats NOAA Pacific Islands Fisheries Science Center

Stephanie Yelenik USGS Pacific Island Ecosystems Research Center

USGCRP Coordinators Allyza Lustig Program Coordinator

Fredric Lipschultz Senior Scientist and Regional Coordinator

Opening Image Credit Honolulu, Hawai'i: NOAA Teacher at Sea Program, NOAA Ship *Hi'ialakai*.

Traceable Accounts

To frame this chapter, the regional leads wanted to maximize inclusiveness and represent the key sectoral interests of communities and researchers. To select sectors and a full author team, the coordinating lead author and regional chapter lead author distributed an online Google survey from September to October 2016. The survey received 136 responses representing Hawai'i and all the U.S.-Affiliated Pacific Islands (USAPI) jurisdictions; respondents identified which of the National Climate Assessment (NCA) sectors they were most interested in learning about with respect to climate change in the Pacific Islands and suggested representative case studies.²²³ The five top sectors were picked as the focus of the chapter, and a total of eight lead authors with expertise in those sectors were invited to join the regional team. To solicit additional participation from potential technical contributors across the region, two informational webinars spanning convenient time zones across the Pacific were held; 35 people joined in. The webinars outlined the NCA history and process, as well as past regional reports and ways to participate in this Fourth National Climate Assessment (NCA4).

A critical part of outlining the chapter and gathering literature published since the Third National Climate Assessment (NCA3)²²⁴ was done by inviting technical experts in the key sectors to participate in a half-day workshop led by each of the lead authors. A larger workshop centered on adaptation best practices was convened with participants from all sectors, as well as regional decision-makers. In all, 75 participants, including some virtual attendees, took part in the sectoral workshops on March 6 and 13, 2017. Finally, to include public concerns and interests, two town hall discussion events on March 6 and April 19, 2017, were held in Honolulu, Hawai'i, and Tumon, Guam, respectively. Approximately 100 participants attended the town halls. Throughout the refining of the Key Messages and narrative sections, authors met weekly both via conference calls and in person to discuss the chapter and carefully review evidence and findings. Technical contributors were given multiple opportunities to respond to and edit sections. The process was coordinated by the regional chapter lead and coordinating lead authors, as well as the Pacific Islands sustained assessment specialist.

Key Message 1

Threats to Water Supplies

Dependable and safe water supplies for Pacific island communities and ecosystems are threatened by rising temperatures (*very high confidence*), changing rainfall patterns (*low confidence*), sea level rise (*very high confidence*), and increased risk of extreme drought and flooding (*medium confidence*). Islands are already experiencing saltwater contamination due to sea level rise, which is expected to catastrophically impact food and water security, especially on low-lying atolls (*medium confidence*). Resilience to future threats relies on active monitoring and management of watersheds and freshwater systems.

Description of evidence base

Vulnerability of water supplies to climate change: With their isolation and limited land areas, Hawai'i and the USAPI are vulnerable to the effects of climate change on water supplies.^{72,225} Ongoing and projected changes in temperature and precipitation will have negative effects on water supplies in Hawai'i and some parts of the USAPI. For example, stream low flow and base flow in Hawai'i decreased significantly over the period 1913–2008, which is at least partly explained by a decline in precipitation.

Temperature change: In Hawai'i, air temperature increased by 0.76°F (0.42°C) over the past 100 years. The year 2015 was the warmest on record at 1.43°F (0.79°C) above the 100-year average. Mean and minimum (nighttime) temperatures both show long-term, statistically significant increasing trends, while the diurnal temperature range (the average difference between daily minimum and maximum temperature) shows a long-term, statistically significant decreasing trend.⁵⁹ Estimates of historical temperature changes in Hawai'i are based on the relatively few observing stations with long records and represent the best available data. Further temperature increases in the Hawai'i–USAPI region are highly likely. Northern tropical Pacific (including Micronesia) sea level air temperatures are expected to increase by 2.2°–2.7°F (1.2°–1.5°C) by mid-century and by 2.7°–5.9°F (1.5°–3.3°C) by 2100.⁶³ Southern tropical Pacific (including American Sāmoa) sea level air temperatures are expected to increase by 1.8°–3.1°F (1.0°–1.7°C) by mid-century and by 2.5°–5.8°F (1.4°–3.2°C) by 2100.⁶³ Increasing temperatures throughout the Hawai'i–USAPI region might cause increases in potential evapotranspiration,²²⁶ with consequent negative impacts on water supplies.

Precipitation change: While Hawai'i precipitation has experienced upward and downward changes across a range of timescales, more than 90% of the state had a net downward rainfall trend during 1920-2012.60 Projections of future precipitation changes in Hawai'i are still uncertain. Using a dynamical downscaling approach to project climate changes in Hawai'i for the 20-year period at the end of the this century under a middle-of-the-road scenario (SRES A1B) resulted in increases in mean annual rainfall of up to 30% in the wet windward areas of Hawai'i and Maui Islands and decreases of 40% in some of the dry leeward and high-elevation interior areas.³⁴ Somewhat different results were obtained using an independent statistical downscaling method.³⁴ For the lower scenario (RCP4.5), mean annual rainfall in Hawai'i is projected by statistical downscaling to have only small changes in windward areas of Hawai'i and Maui Islands, to decrease by 10%-20% in windward areas of the other islands, and to decrease by up to 60% in leeward areas for the period 2041–2070. For the same scenario, the late-century (2071–2100) projection is similar to the 2041–2070 projection, except that a larger portion of the leeward areas will experience reductions of 20%-60%. For the higher scenario (RCP8.5), windward areas of Hawai'i and Maui Islands will see changes between +10% and -10%, and rainfall in leeward areas will decrease by 10% to more than 60% by the 2041-2070 period. By the late-century period (2071-2100), windward areas of Hawai'i and Maui Islands will see increases of up to 20%, windward areas on other islands will have decreases of 10% to 30%, and leeward areas will have decreases of 10% to more than 60%. The number of climate and water resources monitoring stations has declined across the region,^{23,76,77} reducing the ability of researchers to project future changes in climate.

Trends in hydrological extremes in Hawai'i: Increasing trends in extreme 30-day rainfall and the lengths of consecutive dry-day and consecutive wet-day periods⁶⁶ indicate that Hawai'i's rainfall is becoming more extreme and suggest that both droughts and floods are becoming more frequent in Hawai'i. With the addition of more years of observed data, and a more detailed spatiotemporal analysis from a grid-box level down to the island level, this contrasts with the earlier findings of a decreasing trend in the number of extreme rainfall events in Hawai'i.²²⁷

Saltwater contamination due to sea level rise: Sea level rise exacerbates the existing vulnerability of groundwater lenses on small coral islands to contamination by saltwater intrusion by amplifying the impacts of freshwater lens-shrinking droughts and storm-related overwash events.⁶⁹

Major uncertainties

Effects of warming on evapotranspiration: There are uncertainties in how warming will affect cloud cover, solar radiation, humidity, and wind speed. All of these affect potential evapotranspiration and changes in soil moisture, and the effects will differ by region.²²⁸

Future precipitation changes: Global models differ in their projections of precipitation changes for the Hawai'i–USAPI region.⁶³ For Hawai'i, downscaled projections differ according to the choice of global model time horizon, emissions scenario, and downscaling method.²²⁹

Description of confidence and likelihood

There is *very high confidence* in further increases in temperature in the region, based on the consistent results of global climate models showing continued significant increases in temperature in the Hawai'i–USAPI region for all plausible emissions scenarios.

There is *low confidence* regarding projected changes in precipitation patterns, stemming from the divergent results of global models and downscaling approaches and from uncertainties around future emissions. However, for leeward areas of Hawai'i and the eastern part of the Federated States of Micronesia (FSM), future decreases in precipitation are somewhat more likely, based on greater agreement between downscaling approaches for Hawai'i and greater agreement among global models for eastern FSM.

There is *very high confidence* in future increases in sea level, based on widely accepted evidence that warming will increase global sea level, with amplified effects in the low latitudes.

There is *medium confidence* in the increasing risk of both drought and flood extremes patterns, based on both observed changes (for example, increasing lengths of wet and dry periods) and projected effects of warming on extreme weather globally.

There is *medium confidence* in possible future catastrophic impacts on food and water security resulting from saltwater contamination in low atolls due to sea level rise; this is based on *very high confidence* in continuing sea level rise, the known effects of saltwater contamination on water supply and agriculture, and uncertainty regarding the effectiveness of adaptation measures.

Key Message 2

Terrestrial Ecosystems, Ecosystem Services, and Biodiversity

Pacific island ecosystems are notable for the high percentage of species found only in the region, and their biodiversity is both an important cultural resource for island people and a source of economic revenue through tourism (*very high confidence*). Terrestrial habitats and the goods and services they provide are threatened by rising temperatures (*very likely, very high confidence*), changes in rainfall (*likely, medium confidence*), increased storminess (*likely, medium confidence*), and land-use change (*very likely, very high confidence*). These changes promote the spread of invasive species (*likely, low confidence*) and reduce the ability of habitats to support protected species and sustain human communities (*likely, medium confidence*). Some species are expected to become extinct (*likely, medium confidence*) and others to decline to the point of requiring protection and costly management (*likely, high confidence*).

Description of evidence base

Projections of sea level rise have been made at both regional and local scales (see Traceable Account for Key Message 3). Based on these projections, the effects of sea level rise on coastal ecosystems have been evaluated for the Northwest Hawaiian Islands.^{18,83,84,86,171,228} There has also been an assessment of the effects of climate change to many small islands across the Pacific Islands region.⁷⁰ The effect of sea level rise (and global warming) on mangroves has also been evaluated.^{86,230,231,232}

Forecasts of how climate change will affect rainfall and temperature in the main Hawaiian Islands have been based on both statistical and dynamical downscaling of global climate models (GCMs; see Traceable Account for Key Message 1). Statewide vulnerability models have been developed for nearly all species of native plants²³³ and forest birds,⁴³ showing substantial changes in the available habitat for many species. More detailed modeling within Hawai'i Volcanoes National Park has suggested that rare and listed plants being managed in Special Ecological Areas will experience climate changes that make the habitat in these areas unsuitable.⁹¹

Effects of climate change on streamflow in Hawai'i will largely be driven by changes in rainfall, although geologic conditions affect the discharge of groundwater that provides base flow during dry weather.²³⁴ A regional watershed model from the windward side of Hawai'i Island suggested that control of an invasive tree with high water demand would somewhat mitigate decreases in streamflow that might be caused by a drier climate.⁴⁴ Finally, it has been suggested that ocean acidification will decrease the viability of the planktonic larvae of native Hawaiian stream fishes.⁹⁹

Major uncertainties

The timing and magnitude of sea level rise are somewhat uncertain. There is greater uncertainty on how climate change will affect the complex patterns of precipitation over the high islands of Hawai'i. There is also high uncertainty about how plants will respond to changes in their habitats and the extent to which climate change will foster the spread of invasive species.

Description of confidence and likelihood

It is *very likely* that air and water temperatures will increase and that sea level will rise (*very high confidence*). Research indicates that global mean sea level rise will exceed previous estimates and that, in the USAPI, sea level rise is likely to be higher than the global mean (*likely, high confidence*). As a result, it is *likely* that climate change will affect low-lying and coastal ecosystems in Hawai'i and other Pacific islands, with *medium confidence* in forecasts of the effects on these ecosystems.

There is *low confidence* as to how rainfall patterns will shift across the main Hawaiian Islands. It is considered *likely* that changes in rainfall will result in ecologic shifts expected to threaten some species. However, there is *low confidence* in specific ecologic forecasts, because the direction and magnitude of rainfall changes are uncertain and there is a lack of robust understanding of how species will respond to those changes. It seems *as likely as not* that the responses of terrestrial biomes and species to climate change will result in additional complexity in the management of rare and threatened species.

Key Message 3

Coastal Communities and Systems

The majority of Pacific island communities are confined to a narrow band of land within a few feet of sea level. Sea level rise is now beginning to threaten critical assets such as ecosystems, cultural sites and practices, economics, housing and energy, transportation, and other forms of infrastructure (*very likely, very high confidence*). By 2100, increases of 1–4 feet in global sea level are very likely, with even higher levels than the global average in the U.S.-Affiliated Pacific Islands (*very likely, high confidence*). This would threaten the food and freshwater supply of Pacific island populations and jeopardize their continued sustainability and resilience (*likely, high confidence*). As sea level rise is projected to accelerate strongly after mid-century, adaptation strategies that are implemented sooner can better prepare communities and infrastructure for the most severe impacts.

Description of evidence base

Multiple lines of research have shown that changes in melting in Greenland,¹¹⁰ the Antarctic,¹⁰⁷ and among alpine glaciers,¹¹¹ as well as the warming of the ocean,¹¹³ have occurred faster than expected. The rate of sea level rise is accelerating,¹⁰³ and the early signs of impact are widely documented.⁹ Relative to the year 2000, global mean sea level (GMSL) is *very likely* to rise 0.3–0.6 feet (9–18 cm) by 2030, 0.5–1.2 feet (15–38 cm) by 2050, and 1.0–4.3 feet (30–130 cm) by 2100 (*very high confidence* in lower bounds; *medium confidence* in upper bounds for 2030 and 2050; *low confidence* in upper bounds for 2100).^{17,105} Future greenhouse gas (GHG) emissions have little effect on projected average sea level rise in the first half of the century, but they significantly affect projections for the second half of the century. Emerging science regarding Antarctic ice sheet stability suggests that, for high emission scenarios, a GMSL rise exceeding 8 feet (2.4 m) by 2100 is physically possible, although the probability of such an extreme outcome cannot currently be assessed. Regardless of pathway, it is extremely likely that GMSL rise will continue beyond 2100 (*high confidence*).¹⁰⁵

Changes in precipitation,²³⁵ Pacific sea level,⁴ climate variability,³ and the unsustainable practices of many human communities among Pacific islands¹²⁷ all converge to increase the vulnerability of coastal populations¹³⁵ as climate change continues in the future.⁵⁵ As sea level rises and average atmospheric temperature continues to increase, wave events³⁷ associated with changing weather patterns¹⁴⁰ constitute a growing mechanism for delivering¹² damaging saltwater into island aquifer systems,¹³ ecosystems,¹²⁹ and human infrastructure systems.¹⁷

In Hawai'i, studies by the Hawai'i Climate Change Mitigation and Adaptation Commission⁴² reveal that with 3.2 feet of sea level rise, over 25,800 acres of land in the state would be rendered unusable. Some of that land would erode into the ocean, some would become submerged by inches or feet of standing water, and some areas would be dry most of the year but repeatedly washed over by seasonal high waves. Statewide, about 34% of that potentially lost land is designated for urban use, 25% is designated for agricultural use, and 40% is designated for conservation. The loss of urban land is expected to increase pressure on the development of inland areas, including those designated as agricultural and conservation lands. Across the state, over 6,500 structures located near the shoreline would be compromised or lost with 3.2 feet of sea level rise. Some of these vulnerable structures include houses and apartment buildings, and their loss would result in over 20,000 displaced residents in need of new homes. The value of projected flooded structures, combined with the land value of the 25,800 acres projected to be flooded, amounts to over \$19 billion across the state (in 2013 dollars; \$19.6 billion in 2015 dollars). However, this figure does not encompass the full loss potential in the state, as monetary losses that would occur from the chronic flooding of roads, utilities, and other public infrastructure were not analyzed in this report and are expected to amount to as much as an order of magnitude greater than the potential economic losses from land and structures. For example, over 38 miles of major roads would be chronically flooded across the state with 3.2 feet of sea level rise. Utilities, such as water, wastewater, and electrical systems, often run parallel and underneath roadways, making lost road mileage a good indication of the extent of lost utilities. This chronic flooding of infrastructure would have significant impacts on local communities as well as reverberating effects around each island.

The loss of valuable natural and cultural resources across all islands would cost the state dearly, due to their intrinsic value. Beaches that provide for recreation, wildlife habitat, and cultural tradition would erode, from iconic sites such as Sunset Beach on O'ahu to neighborhood beach access points rarely visited by anyone except local residents. Some beaches would be lost entirely if their landward migration is blocked by roads, structures, shoreline armoring, or geology. The flooding of the more than 2,000 on-site sewage disposal systems with 3.2 feet of sea level rise would result in diminished water quality in streams and at beaches and shoreline recreation areas. The loss of and harm to native species and entire ecosystems would have implications for Hawaiian cultural traditions and practices, which are closely tied to the natural environment. Further, nearly 550 cultural sites in the state would be flooded, and many Hawaiian Home Lands communities would be impacted by flooding. In some cases, inland migration or careful relocation of these natural and cultural resources is expected to be possible. In other cases, the resources are inextricably bound to place and would be permanently altered by flooding.⁴²

Marra and Kruk (2017)¹⁴² describe climate trends for the USAPI. Globally and locally, observations of GHG concentrations, surface air temperatures, sea level, sea surface temperature, and ocean acidification show rising trends at an increasing rate. Trends in measures of rainfall, surface

winds, and tropical cyclones are not as readily apparent. Patterns of climate variability characterize these measures and tend to mask long-term trends. A lack of high-quality, long-term observational records, particularly with respect to in situ stations, contributes to difficulties in discerning trends. To maintain and enhance our ability to assess environmental change, attention needs to be given to robust and sustained monitoring.

There are consistent subregional changes in the number of days with high winds. The global frequency of tropical cyclones (TCs) appears to be showing a slow downward trend since the early 1970s. In the Pacific region, long-term TC trends in frequency and intensity are relatively flat, with the record punctuated by as many active as inactive years.¹⁴²

Major uncertainties

Major uncertainties lie in understanding and projecting the future melting behavior of the Antarctic and Greenland ice sheets. To date, new observations attest to melting occurring at higher than expected rates. If this continues to be the case, it is plausible for future sea level rise to exceed even worst-case scenarios. Secondary feedbacks to warming, such as changes in the global thermohaline circulation; shifts in major weather elements, such as the intertropical convergence zone and the polar jet stream; and unexpected modes of heat distribution across the hemispheres risk complex responses in the climate system that are not well understood. Pacific climate variability is a governing element that amplifies many aspects of climate change, such as drought, sea level, storminess, and ocean warming. A number of mechanisms through which climate change might alter Pacific variability nave been proposed on the basis of physical modeling, but our understanding of the variability remains low, and confidence in projected changes is also low. For instance, in any given Pacific region, our understanding of future TC occurrence, intensity, and frequency is low. Future physical responses to climate change that have not yet been described are possible. These uncertainties greatly limit our ability to identify the chronology of changes to expect in the future.

Description of confidence and likelihood

There is very high confidence that a continued rise in global temperature will lead to increases in the rate of sea level rise. There is less confidence in the projected amounts of sea level rise during this century, and there is *low confidence* in the upper bounds of sea level rise by the end of the century. Sea level rise will very likely lead to saltwater intrusion, coastal erosion, and wave flooding. It is very likely this will strain the sustainability of human infrastructure systems, limit freshwater resources, and challenge food availability. If the high-end projections of future sea level rise materialize, it is very likely this will threaten the very existence of Pacific island coastal communities.

Key Message 4

Oceans and Marine Resources

Fisheries, coral reefs, and the livelihoods they support are threatened by higher ocean temperatures and ocean acidification (*very likely, high confidence*).Widespread coral reef bleaching and mortality have been occurring more frequently, and by mid-century these events are projected to occur annually, especially if current trends in emissions continue (*likely, medium confidence*). Bleaching and acidification will result in loss of reef structure, leading to lower fisheries yields, and loss of coastal protection and habitat (*very likely, very high confidence*). Declines in oceanic fishery productivity of up to 15% and 50% of current levels are projected by mid-century and 2100, respectively, under the higher scenario (RCP8.5; *likely, medium confidence*).

Description of evidence base

The Key Message was developed based on input from an expert working group convened at the outset of this section development and supported by extensive literature.

Ocean warming: NCA3 documented historical increases in sea surface temperature (SST), and current levels in much of the region have now exceeded the upper range of background natural variation.^{32,154} Future increases are projected even under lower-than-current emissions rates.^{123,154}

Ocean acidification: Atmospheric carbon dioxide levels recorded at Mauna Loa, Hawai'i, have recently exceeded 400 parts per million, and oceanic pH levels measured off O'ahu have steadily declined from an annual average of about 8.11 to 8.07 over the past 25 years (data from Hawai'i Ocean Time Series, SOEST, University of Hawai'i) and are projected to decrease to 7.8 by 2100.¹²³ As pH declines, it lowers the saturation level of aragonite (the form of calcium carbonate used by corals and many other marine organisms), reducing coral and shell growth.¹²⁵ By the end of the century, aragonite saturation is projected to decline from a current level of 3.9 to 2.4, representing extremely marginal conditions for coral reef growth.^{32,123,159,161}

Bleaching events: These continue to occur—most recently over successive years—with widespread impacts.^{45,158} Sea surface temperature time series from a suite of Climate Model Intercomparison Project 5 outputs that are statistically downscaled to 4 km resolution are used to project the year when coral reefs will begin to experience annual bleaching under the higher scenario (RCP8.5).⁴⁶ These data forecast that bleaching will be an annual event for the region starting in about 2035.⁴⁶

Mortality: During the 2014–2015 bleaching events, coral mortality in western Hawai'i was estimated at 50%⁴⁵ and over 90% at the pristine equatorial Jarvis Atoll.¹⁵⁶

Coral reef ecosystem impacts: Coral reef cover around the Pacific Islands region is projected to decline from the current average level of about 40% to 15%–30% by 2035 and 10%–20% by 2050.¹²³ The loss of coral reef habitat is projected to reduce fish abundance and fisheries yields by 20%.¹²³ Loss of coral reefs will result in increased coastal erosion.^{23,236} Tourism is the major economic engine in Hawai'i, and healthy coral reef ecosystems are critical to this economy. Under the higher scenario (RCP8.5), coral reef loss is projected to result in a total economic loss of \$1.3 billion per

year in 2050 and \$1.9 billion per year in 2090 (in 2015 dollars, undiscounted). In 2090, a lower scenario (RCP4.5) would avoid 16% of coral cover loss and \$470 million per year (in 2015 dollars, undiscounted) compared to the higher scenario.¹⁶² The confidence intervals around these loss estimates under RCP8.5 for 2050 range from a gain of \$240 million to a loss of \$1.9 billion, and for 2090 range from a loss of \$1.7 billion to \$1.9 billion (in 2015 dollars, undiscounted).¹⁶²

Insular fisheries: Insular fishes, including both coral reef fishes and more mobile, coastal pelagics (species such as mahi mahi and wahoo), are impacted both from declines in carrying capacity and loss from migration in response to temperature change. Taken together, declines in maximum catch potential exceeding 50% from late 20th century levels under the higher scenario are projected by 2100 for the exclusive economic zones of most islands in the central and western Pacific.¹⁶³

Oceanic fisheries: A number of studies have projected that ocean warming will result in lower primary productivity due to increased vertical stratification and loss of biodiversity as organisms move poleward.^{129,167,169} Estimates of up to a 50% decline in fisheries yields are projected with two different modeling approaches.^{129,169} The impact of climate change specifically on fisheries targeting bigeye, yellowfin, and skipjack tunas in the western and central equatorial Pacific has been explored with fisheries models.^{123,237,238} However, there is considerable uncertainty in the projections of population trends, given our lack of understanding of how the various life stages of these species will respond and the sensitivity of the projections to the specific model used.^{238,239}

Major uncertainties

A major uncertainty for coral reefs is whether they can evolve rapidly enough to keep up with the changing temperature and pH.^{164,165} In the oceanic ecosystem, the impacts of changing ocean chemistry on the entire food web are not well understood but are expected to result in shifts in the composition of the species or functional groups, altering the energy flow to top trophic levels.^{240,241} For example, a shift in the micronekton community composition (squids, jellyfishes, fishes, and crustaceans) was projected to alter the abundance of food available to fishes at the top of the food web.²⁴⁰ The impact of climate change on the intensity and frequency of interannual and decadal modes of climate variability (such as El Niño–Southern Oscillation and Pacific Decadal Oscillation) is not well known but has very important consequences.¹

Description of confidence and likelihood

There is *high confidence* that fisheries and the livelihoods they support are threatened by warmer ocean temperatures and ocean acidification. Widespread and multiyear coral reef bleaching and mortality are already occurring. It is *likely*, based on modeled SST projections, that by mid-century, bleaching will occur annually with associated mortality.

There is *medium confidence* in the projection of annual bleaching by mid-century, as it does not take into account any adaptation in corals.

There is *high confidence* that bleaching and rising seawater acidity will result in loss of reef structure, leading to lower fisheries yields and loss of coastal protection. This is deemed *very likely* because significant coral mortality has recently been observed in western Hawaiian coral reefs that suffered from the 2015 bleaching event. Further, the positive relationship between fish

density and coral reef cover is well established. The magnitude of this impact depends on the extent that coral species exhibit adaptive or resilience capacity.

There is *medium confidence* that declines in oceanic fishery productivity of up to 15% and 50% are likely by mid-century and 2100, respectively. These declines are considered *likely* because we have seen related linkages between climate variability such as ENSO and the Pacific Decadal Oscillation and fisheries yields that provide an analog in some ways to global warming impacts. The uncertainty lies in our limited understanding of the linkages and feedbacks in the very complex oceanic food web. As temperate habitats warm, they will likely gain some tropical species, while the tropical habitats will likely only lose species.

Key Message 5

Indigenous Communities and Knowledge

Indigenous peoples of the Pacific are threatened by rising sea levels, diminishing future freshwater availability, and shifting ecosystem services. These changes imperil communities' health, well-being, and modern livelihoods, as well as their familial relationships with lands, territories, and resources (*likely, high confidence*). Built on observations of climatic changes over time, the transmission and protection of traditional knowledge and practices, especially via the central role played by Indigenous women, are intergenerational, place-based, localized, and vital for ongoing adaptation and survival.

Description of evidence base

The research supporting this Key Message examines the impacts of climate change on the lands, territories, and resources of the Pacific region and its Indigenous communities.

It is foundational to highlight the interconnectedness and important familial relationship Indigenous peoples have with their lands, territories, and resources. Native Hawaiian attorneys and professors Sproat and Akutagawa discuss the health impacts and threats that climate change poses for Indigenous communities and their relationship with ancestral resources. Sproat states that "any such loss will result in the loss of culture."¹⁷⁷ Further support is found in a community health assessment done by Akutagawa and others that states, "In traditional Hawaiian conceptions of health, personal harmony and well-being are deemed to stem from one's relationship with the land, sea, and spiritual world."¹⁷⁶

Governments and their support institutions are also sharing outcomes of projects they've initiated over the years that document not only the successes but also the challenges, observations, and lessons learned.^{149,179} This includes the recognition of the dominant role of Indigenous women in island communities as gatherers and in household activities; economic development activities like transporting and selling produce;¹⁴⁶ distribution of crops;¹⁷⁹ maintenance of crop diversity, food security, security of income, seed saving, and propagation; transmission of traditional knowledge and practices, especially spiritual practices;¹⁸⁵ and stewarding underwater reef patches and stone enclosures as gardens.²⁴²

In writing this Key Message, the authors considered the body of research focusing on the impacts of climate change on Pacific communities such as sea level rise,^{104,115,147,177,243} ocean acid-ification,^{84,115,147,177,184} and drought.^{147,177,179,184,242,243,244} Clear examples used in the studies illustrate the confidence that Indigenous communities are at high risk for experiencing effects at a physical,^{176,245} social,^{22,175,176,177,184,244} and spiritual level.^{21,84,174,175,176,177,245}

There is very strong evidence that traditional knowledge is key to the resilience and adaptive capacity of Indigenous peoples of the Pacific.^{21,84,176,180,184,185,242}

Major uncertainties

There is no doubt that Indigenous communities of the Pacific are being impacted by climate change. However, the rate and degree of the impacts on the spiritual, relational, and ancestral connectedness vary from community to community and on the type of practice being impacted. This variable is difficult to document and express in certain circumstances. Additionally, the degree of the impact varies according to the livelihoods of the community and the specific climatic and socioeconomic and political circumstances of the island in question.

Description of confidence and likelihood

There is *high confidence* that climate change is having far-reaching effects on the land security, livelihood security, habitat security, and cultural food security of Indigenous peoples of the Pacific.

It is *likely* that most of these impacts will have negative effects on the cultural heritage of the Pacific island communities.

There is *high confidence* that traditional knowledge together with science will support the adaptive capacity of Pacific island communities to survive on their islands.

Key Message 6

Cumulative Impacts and Adaptation

Climate change impacts in the Pacific Islands are expected to amplify existing risks and lead to compounding economic, environmental, social, and cultural costs (*likely, medium confidence*). In some locations, climate change impacts on ecological and social systems are projected to result in severe disruptions to livelihoods (*likely, high confidence*) that increase the risk of human conflict or compel the need for migration. Early interventions, already occurring in some places across the region, can prevent costly and lengthy rebuilding of communities and livelihoods and minimize displacement and relocation (*likely, high confidence*).

Description of evidence base

For Atlantic and eastern North Pacific hurricanes and western North Pacific typhoons, increases are projected in precipitation rates and intensity. The frequency of the most intense of these storms is projected to increase in the western North Pacific and in the eastern North Pacific (see also Key Message 3).²⁴⁶ Studies indicate that Hawai'i will see an increased frequency of tropical cyclones (TCs) due to storm tracks shifting northward in the central North Pacific.^{40,247}

The *Climate Science Special Report* (CSSR) summarizes extensive evidence that is documented in the climate science literature and is similar to statements made in NCA3 and international¹⁰⁶ assessments.³³ More recent downscaling studies have further supported these assessments,²⁴⁸ though pointing out that the changes (future increased intensity and TC precipitation rates) will not necessarily occur in all basins.²⁴⁶

Damage from TCs is significant. Tropical Cyclone Evan struck Sāmoa in December 2012 and caused damage and losses of approximately \$210 million dollars (dollar year not reported), representing 30% of its annual gross domestic product (GDP). Tropical Cyclone Pam struck Vanuatu, Tuvalu, and Kiribati in 2015; in Vanuatu, it killed 11 people and caused approximately \$450 million (dollar year not reported) in damages and losses, equal to 64% of GDP.¹⁹⁶

In the CSSR, future relative sea level rise as shown for the 3.3-feet (1 m) Interagency scenario in 2100 indicates that, because they are far from all glaciers and ice sheets, relative sea level rise in Hawai'i and other Pacific islands due to any source of melting land ice is amplified by the stat-ic-equilibrium effects. Static-equilibrium effects on sea level are produced by the gravitational, elastic, and rotational effects of mass redistribution resulting from ice loss.¹⁰⁵

Sea level rise across Hawai'i is projected to rise another 1–3 feet by the end of this century. Sea level rise has caused an increase in high tide floods associated with nuisance-level impacts. High tide floods are events in which water levels exceed the local threshold (set by the National Oceanic and Atmospheric Administration's National Weather Service) for minor impacts. These events can damage infrastructure, cause road closures, and overwhelm storm drains. Along the Hawaiian coastline, the number of tidal flood days (all days exceeding the nuisance-level threshold) has also increased, with the greatest number occurring in 2002–2003. Continued sea level rise will present major challenges to Hawai'i's coastline through coastal inundation and erosion. Seventy percent of Hawai'i's beaches have already been eroded over the past century, with more than 13 miles of beach completely lost. Sea level rise will also affect Hawai'i's coastal storm water and wastewater management systems and is expected to cause extensive economic impacts through ecosystem damage and losses in property, tourism, and agriculture.²⁴⁷

In the Pacific Islands region, population, urban centers, and critical infrastructure are concentrated along the coasts. This results in significant damages during inundation events. In December 2008, wind waves generated by extratropical cyclones, exacerbated by sea level rise, caused a series of inundation events in five Pacific island nations.⁹ An area of approximately 3,000 km in diameter was affected, impacting approximately 100,000 people. Across the islands, major infrastructure damage and crop destruction resulted, costing millions of dollars and impacting livelihoods, food security, and freshwater resources.

The increases in the frequency and intensity of climate change hazards, including cyclones, wind, rainfall, and flooding, pose an immediate danger to the Pacific Islands region. A decrease in the return times of extreme events, which will reduce the ability of systems to recover, will likely cause long-term declines in welfare.¹⁸¹ For small islands states, the damage costs of sea level rise are large in relation to the size of their economies.^{194,195}

The social science research on climate and conflict suggests a possible association between climate variability and change and conflict. Consensus or conclusive evidence of a causal link

remains elusive. Hsiang et al. (2013)²⁴⁹ find strong causal evidence linking climatic events to human conflict across a range of spatial scales and time periods and across all major regions of the world. They further demonstrate that the magnitude of climate influence is substantial.²⁴⁹ Specifically, large deviations from average precipitation and mild temperatures systematically increase the risk of many types of conflict (intergroup to interpersonal), often substantially. Hsiang and Burke (2014)²⁵⁰ describe their detailed meta-analysis, examining 50 rigorous quantitative studies, and find consistent support for a causal association between climatological changes and various conflict outcomes.²⁵⁰ They note, however, that multiple mechanisms can explain this association and that the literature is currently unable to decisively exclude any proposed pathway between climatic change and human conflict.²⁴⁹

Evidence of the impact of climate on livelihoods is also well established. Barnett and Adger (2003, 2007)^{191,197} are among a range of studies that conclude that climate change poses risks to livelihoods, communities, and cultures.¹⁹⁷ These risks can influence human migration. The United Nations Environment Programme finds that the degree to which climatic stressors affect decisions to migrate depend on a household's vulnerability and sensitivity to climatic factors.²⁰⁶

Major uncertainties

A key uncertainty remains the lack of a supporting, detectable anthropogenic signal in the historical data to add further confidence to some regional projections. As such, confidence in the projections is based on agreement among different modeling studies. Additional uncertainty stems from uncertainty in both the projected pattern and magnitude of future sea surface temperatures.^{33,40,248}

One study projects an increase in tropical cyclone frequency (TCF) of occurrence around the Hawaiian Islands but stipulates that TCF around the Hawaiian Islands is still very low in a warmed climate, so that a quantitative evaluation of the future change involves significant uncertainties.⁴⁰

Uncertainties in reconstructed global mean sea level (GMSL) change relate to the sparsity of tide gauge records, particularly before the middle of the twentieth century, and to the use of a variety of statistical approaches to estimate GMSL change from these sparse records. Uncertainties in reconstructed GMSL change before the 20th century also relate to the lack of geological proxies (preserved physical characteristics of the past environment that can stand in for direct measurement) for sea level change, the interpretation of these proxies, and the dating of these proxies. Uncertainty in attribution relates to the reconstruction of past changes and the magnitude of natural variability in the climate.

Since NCA3, multiple approaches have been used to generate probabilistic projections of GMSL rise. These approaches are in general agreement. However, emerging results indicate that marine portions of the Antarctic ice sheet are more unstable than previously thought. The rate of ice sheet mass changes remains challenging to project.

In sea level rise projections, Antarctic contributions are amplified along U.S. coastlines, while Greenland contributions are dampened; regional sea level is projected to be higher than if driven by a more extreme Greenland contribution and a somewhat less extreme Antarctic contribution.¹⁷

The degree to which climate variability and change impact conflict, and related causal pathways, remains uncertain. This is compounded by the fact that different types of conflict—social, political,

civil, or violent—are conflated.^{209,251} Violent conflict can describe interpersonal–, intergroup–, and international–level disputes. Some researchers contend that systematic research on climate change and armed conflict has not revealed a direct connection.²⁵² Gemenne et al. (2014)²⁰⁸ argue that there is a lack of convincing empirical evidence or theories that explain the causal connection between climate change and security. They do, however, note that there is some evidence for statistical correlation between climatic changes and conflict, broadly referenced.

Gemenne et al. (2014)²⁰⁸ also note that the relationship between climate change and security comes from observation of past patterns and that present and projected climate change have no historical precedent. In effect, understanding past crises and adaptation strategies will no longer be able to help us understand future crises in a time of significant climate change.

The degree to which climate variability and change affect migration decisions made today also remains uncertain. This is in part due to the diverse scenarios that comprise climate migration, which themselves result from multiple drivers of migration.²⁵¹ Burrows and Kinney (2016)²⁵¹ detail examples of climate extremes leading to migration conflicts since 2000, yet they note that there are surprisingly few case studies on recent climate extremes that lead to migration and conflict specifically, despite an increasing body of literature on the theory.

While researchers disagree as to the degree to which climate change drives conflict and migration and the causal pathways that connect them, there is agreement that further research is needed. Buhaug (2015)²⁵² and Gemenne et al. (2014)²⁰⁸ argue for research to develop a more refined theoretical understanding of possible indirect and conditional causal connections between climate change and, specifically, violent conflict.²⁵² Hsiang and Burke (2014)²⁵⁰ would like additional research that reduces the number of competing hypotheses that attempt to explain the overwhelming evidence that climatic variables are one of many important causal factors in human conflict.²⁵⁰ Burrows and Kinney (2016)²⁵¹ explore the potential pathways linking climate change, migration, and increased risk of conflict and argue that future research should focus on other pathways by which climate variability and change are related to conflict, in addition to the climate–migration–conflict pathway. Kallis and Zografos (2014)²⁰⁹ seek greater understanding of the potential harm of certain climate change adaptation measures that have the potential to result in maladaptation by spurring conflict.

Description of confidence and likelihood

There is *medium confidence* that climate change will yield compounding economic, environmental, social, and cultural costs. There is greater evidence of these compounding costs resulting from extreme events that are exacerbated by climate change.

There is *high confidence* that food and water insecurity will result in severe disruptions to livelihoods, including the displacement and relocation of island communities.

It is *likely* that the absence of interventions will result in the costly and lengthy rebuilding of communities and livelihoods and more displacement and relocation. Events have played out repeatedly across the region and have resulted in damage, disruptions, and displacements.

References

- Perlwitz, J., T. Knutson, J.P. Kossin, and A.N. LeGrande, 2017: Large-scale circulation and climate variability. *Climate Science Special Report: Fourth National Climate Assessment, Volume I. Wuebbles, D.J., D.W.* Fahey, K.A. Hibbard, D.J. Dokken, B.C. Stewart, and T.K. Maycock, Eds. U.S. Global Change Research Program, Washington, DC, USA, 161-184. <u>http://</u> dx.doi.org/10.7930/JORV0KVQ
- Wyrtki, K., 1975: El Niño-The dynamic response of the equatorial Pacific Ocean to atmospheric forcing. Journal of Physical Oceanography, 5 (4), 572-584. <u>https://journals.ametsoc.org/doi/ abs/10.1175/1520-0485%281975%29005%3C0572%3</u> <u>AENTDRO%3E2.0.CO%3B2</u>
- Cai, W., S. Borlace, M. Lengaigne, P. van Rensch, M. Collins, G. Vecchi, A. Timmermann, A. Santoso, M.J. McPhaden, L. Wu, M.H. England, G. Wang, E. Guilyardi, and F.-F. Jin, 2014: Increasing frequency of extreme El Niño events due to greenhouse warming. Nature Climate Change, 4 (2), 111-116. <u>http://dx.doi. org/10.1038/nclimate2100</u>
- Widlansky, M.J., A. Timmermann, and W. Cai, 2015: Future extreme sea level seesaws in the tropical Pacific. Science Advances, 1 (8), e1500560. <u>http://</u> dx.doi.org/10.1126/sciadv.1500560
- Meehl, G.A., 1996: Vulnerability of freshwater resources to climate change in the tropical Pacific region. Climate Change Vulnerability and Adaptation in Asia and the Pacific: Manila, Philippines, 15–19 January 1996. Erda, L., W.C. Bolhofer, S. Huq, S. Lenhart, S.K. Mukherjee, J.B. Smith, and J. Wisniewski, Eds. Springer, Netherlands, 203-213. <u>http://dx.doi. org/10.1007/978-94-017-1053-4</u>
- Bassiouni, M. and D.S. Oki, 2013: Trends and shifts in streamflow in Hawai'i, 1913–2008. Hydrological Processes, 27 (10), 1484-1500. <u>http://dx.doi.</u> org/10.1002/hyp.9298
- Ramsay, D., A. Webb, S. Abraham, R. Jackson, and B. Charley, 2000: Kosrae Shoreline Management Plan: Repositioning for Resilience, Executive Summary. National Institute of Water & Atmospheric Research (NIWA), Hamilton, NZ, 8-9 pp. <u>http://kosraecoast. com/what-kosrae-can-do/</u>

- Romine, B.M., C.H. Fletcher, L.N. Frazer, and T.R. Anderson, 2016: Beach erosion under rising sea-level modulated by coastal geomorphology and sediment availability on carbonate reef-fringed island coasts. *Sedimentology*, 63 (5), 1321-1332. <u>http://dx.doi.org/10.1111/sed.12264</u>
- Hoeke, R.K., K.L. McInnes, J.C. Kruger, R.J. McNaught, J.R. Hunter, and S.G. Smithers, 2013: Widespread inundation of Pacific islands triggered by distant-source wind-waves. *Global and Planetary Change*, **108**, 128-138. <u>http://dx.doi.org/10.1016/j.</u> gloplacha.2013.06.006
- Merrifield, M.A., J.M. Becker, M. Ford, and Y. Yao, 2014: Observations and estimates of wave-driven water level extremes at the Marshall Islands. *Geophysical Research Letters*, 41 (20), 7245-7253. <u>http://dx.doi.org/10.1002/2014GL061005</u>
- Habel, S., C.H. Fletcher, K. Rotzoll, and A.I. El-Kadi, 2017: Development of a model to simulate groundwater inundation induced by sea-level rise and high tides in Honolulu, Hawaii. Water Research, **114**, 122-134. http://dx.doi.org/10.1016/j.watres.2017.02.035
- Vitousek, S., P.L. Barnard, C.H. Fletcher, N. Frazer, L. Erikson, and C.D. Storlazzi, 2017: Doubling of coastal flooding frequency within decades due to sea-level rise. Scientific Reports, 7 (1), 1399. <u>http://dx.doi.org/10.1038/s41598-017-01362-7</u>
- Terry, J.P. and A.C. Falkland, 2010: Responses of atoll freshwater lenses to storm-surge overwash in the Northern Cook Islands. Hydrogeology Journal, 18 (3), 749-759. <u>http://dx.doi.org/10.1007/</u> s10040-009-0544-x
- Gingerich, S.B., C.I. Voss, and A.G. Johnson, 2017: Seawater-flooding events and impact on freshwater lenses of low-lying islands: Controlling factors, basic management and mitigation. *Journal of Hydrology*, 551, 676688. <u>http://dx.doi.org/10.1016/j.</u> jhydrol.2017.03.001
- Slangen, A.B.A., M. Carson, C.A. Katsman, R.S.W. van de Wal, A. Köhl, L.L.A. Vermeersen, and D. Stammer, 2014: Projecting twenty-first century regional sealevel changes. *Climatic Change*, **124** (1), 317-332. <u>http://dx.doi.org/10.1007/s10584-014-1080-9</u>

- Mitrovica, J.X., N. Gomez, E. Morrow, C. Hay, K. Latychev, and M.E. Tamisiea, 2011: On the robustness of predictions of sea level fingerprints. *Geophysical Journal International*, **187** (2), 729-742. <u>http://dx.doi.org/10.1111/j.1365-246X.2011.05090.x</u>
- 17. Sweet, W.V., R.E. Kopp, C.P. Weaver, J. Obeysekera, R.M. Horton, E.R. Thieler, and C. Zervas, 2017: Global and Regional Sea Level Rise Scenarios for the United States. NOAA Tech. Rep. NOS CO-OPS 083. National Oceanic and Atmospheric Administration, National Ocean Service, Silver Spring, MD, 75 pp. <u>https://tidesandcurrents.noaa.gov/publications/</u> <u>techrpt83_Global_and_Regional_SLR_Scenarios_</u> for_the_US_final.pdf
- Storlazzi, C.D., E.P.L. Elias, and P. Berkowitz, 2015: Many atolls may be uninhabitable within decades due to climate change. *Scientific Reports*, 5, 14546. <u>http://</u> <u>dx.doi.org/10.1038/srep14546</u>
- Cesar, H.S.J. and P.J.H. van Beukering, 2004: Economic valuation of the coral reefs of Hawai'i. Pacific Science, 58 (2), 231-242. <u>http://dx.doi.org/10.1353/psc.2004.0014</u>
- Polovina, J., A.J. Hobday, J.A. Koslow, and V.S. Saba, 2014: Open ocean systems. Marine Ecosystem-based Management. Fogarty, M.J. and J.J. McCarthy, Eds. Harvard University Press, Cambridge, MA, 429-473.
- Williams, T. and P. Hardison, 2013: Culture, law, risk and governance: Contexts of traditional knowledge in climate change adaptation. *Climatic Change*, **120** (3), 531-544. <u>http://dx.doi.org/10.1007/ s10584-013-0850-0</u>
- 22. Savo, V., D. Lepofsky, J.P. Benner, K.E. Kohfeld, J. Bailey, and K. Lertzman, 2016: Observations of climate change among subsistence-oriented communities around the world. *Nature Climate Change*, **6** (5), 462-473. http://dx.doi.org/10.1038/nclimate2958
- 23. Keener, V., J.J. Marra, M.L. Finucane, D. Spooner, and M.H. Smith, Eds., 2012: Climate Change and Pacific Islands: Indicators and Impacts. Report for the 2012 Pacific Islands Regional Climate Assessment (PIRCA). Island Press, Washington, DC, 170 pp. <u>http://www. pacificrisa.org/projects/pirca/</u>
- 24. CIA, 2017: The World Factbook. U.S. Central Intelligence Agency (CIA), Washington, DC. <u>https://www.cia.gov/</u> library/publications/the-world-factbook/

- Palaseanu-Lovejoy, M., S.K. Poppenga, J.J. Danielson, D.J. Tyler, D.B. Gesch, M. Kottermair, A. Jalandoni, E. Carlson, C. Thatcher, and M. Barbee. 2017: One Meter Topobathymetric Digital Elevation Model for Majuro Atoll, Republic of the Marshall Islands, 1944 to 2016. U.S. Geological Survey. <u>http://dx.doi.</u> org/10.5066/F7416VXX
- 26. U.S. Census Bureau, 2016: Data: State Population Totals Tables: 2010-2016. U.S. Census Bureau, Washington, DC, last modified 2016. <u>https://bit.</u> <u>ly/2DHZZND</u>
- 27. Hawai'i Toursim Authority, 2016: 2015 Annual Visitor Research Report. Hawai'i Toursim Authority, Honolulu, HI. <u>http://files.hawaii.gov/dbedt/visitor/</u> visitor-research/2015-annual-visitor.pdf
- 28. U. S. Energy Information Administration, 2018: Electricity Data Browser [web tool]. EIA, Independent Statistics & Analysis, last modified 2017. <u>https://www.</u> eia.gov/electricity/data/browser/
- 29. Page, C., L. Bony, and L. Schewel, 2007: Island of Hawaii Whole System Project: Phase I Report. Rocky Mountain Institute, 84 pp. <u>http://www.kohalacenter.</u> org/pdf/hi_wsp_2.pdf
- Leung, P.S. and M. Loke, 2008: Economic Impacts of Improving Hawaii's Food Self-sufficiency. EI-16, Economic Impacts, EI-16. University of Hawai'i at Manoa, College of Tropical Agriculture and Human Resources, Manoa, HI, 7 pp. <u>http://hdl.handle.</u> <u>net/10125/12200</u>
- 31. Asifoa-Lagai, M., 2012: "Food Desert" American Samoa: Assessing Food Desert at School Locations. American Samoa Community College, Pago Pago, AS, 21 pp. <u>https://www.ctahr.hawaii.edu/adap/Publications/</u> <u>ADAP_pubs/2012-FoodDesertReport.pdf</u>
- 32. Leong, J.-A., J.J. Marra, M.L. Finucane, T. Giambelluca, M. Merrifield, S.E. Miller, J. Polovina, E. Shea, M. Burkett, J. Campbell, P. Lefale, F. Lipschultz, L. Loope, D. Spooner, and B. Wang, 2014: Ch. 23: Hawai'i and U.S. Affiliated Pacific Islands. Climate Change Impacts in the United States: The Third National Climate Assessment. Melillo, J.M., T.C. Richmond, and G.W. Yohe, Eds. U.S. Global Change Research Program, Washington, DC, 537-556. <u>http://dx.doi. org/10.7930/J0W66HPM</u>

- USGCRP, 2017: Climate Science Special Report: Fourth National Climate Assessment, Volume I. Wuebbles, D.J., D.W. Fahey, K.A. Hibbard, D.J. Dokken, B.C. Stewart, and T.K. Maycock, Eds. U.S. Global Change Research Program, Washington, DC, 470 pp. <u>http://</u> dx.doi.org/10.7930/J0J964J6
- Elison Timm, O., T.W. Giambelluca, and H.F. Diaz, 2015: Statistical downscaling of rainfall changes in Hawai'i based on the CMIP5 global model projections. Journal of Geophysical Research Atmospheres, 120 (1), 92–112. http://dx.doi.org/10.1002/2014JD022059
- 35. Zhang, C., Y. Wang, K. Hamilton, and A. Lauer, 2016: Dynamical downscaling of the climate for the Hawaiian Islands. Part II: Projection for the late twenty-first century. *Journal of Climate*, **29** (23), 8333-8354. <u>http://dx.doi.org/10.1175/JCLI-D-16-0038.1</u>
- Elison Timm, O., 2017: Future warming rates over the Hawaiian Islands based on elevation-dependent scaling factors. *International Journal of Climatology*, 37, 1093-1104. http://dx.doi.org/10.1002/joc.5065
- Shope, J.B., C.D. Storlazzi, L.H. Erikson, and C.A. Hegermiller, 2016: Changes to extreme wave climates of islands within the western tropical Pacific throughout the 21st century under RCP 4.5 and RCP 8.5, with implications for island vulnerability and sustainability. *Global and Planetary Change*, 141, 25-38. http://dx.doi.org/10.1016/j.gloplacha.2016.03.009
- Storlazzi, C.D., J.B. Shope, L.H. Erikson, C.A. Hergermiller, and P.L. Barnard, 2015: Future Wave and Wind Projections for United States and United States-Affiliated Pacific Islands. USGS Open-File Report 2015–1001. 426 pp. <u>http://dx.doi.org/10.3133/</u> <u>ofr20151001</u>
- 39. AMAP, 2017: Summary for Policy-Makers. Snow, Water, Ice and Permafrost. Arctic Monitoring and Assessment Programme (AMAP), Oslo, Norway, 20 pp. <u>https://www.amap.no/documents/doc/Snow-Water-Ice-and-Permafrost.-Summary-for-Policymakers/1532</u>
- Murakami, H., B. Wang, T. Li, and A. Kitoh, 2013: Projected increase in tropical cyclones near Hawaii. Nature Climate Change, 3 (8), 749-754. <u>http://dx.doi.org/10.1038/nclimate1890</u>
- Rotzoll, K. and C.H. Fletcher, 2013: Assessment of groundwater inundation as a consequence of sealevel rise. Nature Climate Change, 3 (5), 477-481. http://dx.doi.org/10.1038/nclimate1725

- 42. Hawai'i Climate Commission, 2017: Hawai'i Sea Level Rise Vulnerability and Adaptation Report. Hawai'i Climate Change Mitigation and Adaptation Commission, Honolulu, HI, 264 pp. <u>https:// climateadaptation.hawaii.gov/wp-content/ uploads/2017/12/SLR-Report_Dec2017.pdf</u>
- 43. Fortini, L.B., A.E. Vorsino, F.A. Amidon, E.H. Paxton, and J.D. Jacobi, 2015: Large-scale range collapse of Hawaiian forest birds under climate change and the need 21st century conservation options. PLOS ONE, **10**, e0144311. <u>http://dx.doi.org/10.1371/journal.pone.0140389</u>
- 44. Strauch, A.M., C.P. Giardina, R.A. MacKenzie, C. Heider, T.W. Giambelluca, E. Salminen, and G.L. Bruland, 2017: Modeled effects of climate change and plant invasion on watershed function across a steep tropical rainfall gradient. Ecosystems, **20** (3), 583-600. http://dx.doi.org/10.1007/s10021-016-0038-3
- 45. Eakin, C.M., G. Liu, A.M. Gomez, J.L. De La Cour, S.F. Heron, W.J. Skirving, E.F. Geiger, K.V. Tirak, and A.E. Strong, 2016: Global coral bleaching 2014-2017: Status and an appeal for observations. Reef Encounter, 31 (1), 20-26. <u>http://coralreefs.org/wp-content/uploads/2014/03/Reef-Encounter-43-April-2016-HR.pdf</u>
- 46. van Hooidonk, R., J. Maynard, J. Tamelander, J. Gove, G. Ahmadia, L. Raymundo, G. Williams, S.F. Heron, and S. Planes, 2016: Local-scale projections of coral reef futures and implications of the Paris Agreement. Scientific Reports, 6, 39666. <u>http://</u>dx.doi.org/10.1038/srep39666
- 47. Kramer, K.L., S.P. Cotton, M.R. Lamson, and W.J. Walsh, 2016: Bleaching and catastrophic mortality of reef-building corals along west Hawai'i island: Findings and future directions. In *Bridging Science* to Policy: Proceedings of the 13th International Coral Reef Symposium, Honolulu, HI, 2016. Charles, B., S.L. Coles, and N.P. Spies, Eds., 219-230. <u>http://coralreefs.org/wp-content/uploads/2016/12/Session-30-Kramer_etal_ICRS_Final-1-2.pdf</u>
- 48. Rupic, M., L. Wetzell, J.J. Marra, and S. Salwani, 2018: 2014-2016 El Niño Assessment Report: An Overview of the Impacts of the 2014-16 El Niño on the U.S.-Affiliated Pacific Islands (USAPI). NOAA National Centers for Environmental Information (NCEI), Honolulu, HI, 48 pp. <u>https://www.ncdc.noaa. gov/sites/default/files/attachments/ENSOTT_ Report_02.26.2018%20FINAL%20draft.pdf</u>

- Mantua, N.J., S.R. Hare, Y. Zhang, J.M. Wallace, and R.C. Francis, 1997: A Pacific interdecadal climate oscillation with impacts on salmon production. Bulletin of the American Meteorological Society, 78 (6), 1069-1080. <u>http://dx.doi. org/10.1175/1520-0477(1997)078<1069:APICOW>2.0. CO;2
 </u>
- 50. Sutton, J., N. Luchetti, E. Wright, M.C. Kruk, and J.J. Marra, 2015: An El Niño Southern Oscillation (ENSO) Based Precipitation Climatology for the United States Affiliated Pacific Islands (USAPI) Using the PERSIANN Climate Data Record (CDR). NOAA National Centers for Environmental Information, Asheville, NC, 478 pp. <u>ftp://ftp.ncdc.noaa.gov/pub/data/coastal/ENSO_ Rainfall_Atlas.pdf</u>
- Luchetti, N.T., J.R.P. Sutton, E.E. Wright, M.C. Kruk, and J.J. Marra, 2016: When El Niño rages: How satellite data can help water-stressed islands. Bulletin of the American Meteorological Society, 97, 2249-2255. http://dx.doi.org/10.1175/BAMS-D-15-00219.1
- Cai, W., G. Wang, A. Santoso, M.J. McPhaden, L. Wu, F.-F. Jin, A. Timmermann, M. Collins, G. Vecchi, M. Lengaigne, M.H. England, D. Dommenget, K. Takahashi, and E. Guilyardi, 2015: Increased frequency of extreme La Niña events under greenhouse warming. Nature Climate Change, 5 (2), 132-137. http://dx.doi.org/10.1038/nclimate2492
- 53. Green Climate Fund, 2015: Accredited Entity: Secretariat of the Pacific Regional Environment Programme (SPREP). Green Climate Fund, Incheon, Republic of Korea. <u>http://www.greenclimate.</u> <u>fund/-/secretariat-of-the-pacific-regional-</u> <u>environment-programme</u>
- 54. Hawaii Climate Adaptation Initiative Act (H.B. No. 1714). Legislature of the State of Hawai'i, 2014. http://www.capitol.hawaii.gov/session2014/bills/ HB1714_.HTM
- 55. Pacific Islands Forum, 2013: Majuro Declaration for Climate Leadership [Annex 1 and 2 of the 44th Forum Communiqué]. Pacific Islands Forum Secretariat, Majuro, Republic of the Marshall Islands, 12 pp. <u>http://www.daghammarskjold.se/wp-content/</u><u>uploads/2014/12/44th-PIFS-Majuro-Outcome.pdf</u>
- 56. Dateline Pacific, 2016: Little water left as Micronesia struggles with long drought. Radio New Zealand. <u>http://www.radionz.co.nz/international/</u> <u>programmes/datelinepacific/audio/201795416/</u> <u>little-water-left-as-micronesia-struggles-withlong-drought</u>

- 57. Fletcher, C.H. and B.M. Richmond, 2010: Climate Change in the Federated States of Micronesia: Food and Water Security, Climate Risk Management, and Adaptive Strategies. Report of Findings 2010. Hawaii Sea Grant College Program, Honolulu, HI, 29 pp. <u>http://national.doe.fm/Climate%20Change/ Climate%20change%20in%20the%20FSM.pdf</u>
- 58. Cheriton, O.M., C.D. Storlazzi, and K.J. Rosenberger, 2016: Observations of wave transformation over a fringing coral reef and the importance of low-frequency waves and offshore water levels to runup, overwash, and coastal flooding. *Journal of Geophysical Research Oceans*, **121** (5), 3121-3140. <u>http://dx.doi.org/10.1002/2015JC011231</u>
- 59. McKenzie, M.M. 2016: Regional Temperature Trends in Hawai'i: A Century of Change, 1916–2015. M.A., Master's Department of Geography, University of Hawai'i at Mānoa. http://hdl.handle.net/10125/51292
- 60. Frazier, A.G. and T.W. Giambelluca, 2017: Spatial trend analysis of Hawaiian rainfall from 1920 to 2012. *International Journal of Climatology*, **37** (5), 2522-2531. http://dx.doi.org/10.1002/joc.4862
- McGree, S., K. Whan, D. Jones, L.V. Alexander, A. Imielska, H. Diamond, E. Ene, S. Finaulahi, K. Inape, L. Jacklick, R. Kumar, V. Laurent, H. Malala, P. Malsale, T. Moniz, M. Ngemaes, A. Peltier, A. Porteous, R. Pulehetoa-Mitiepo, S. Seuseu, E. Skilling, L. Tahani, F. Teimitsi, U. Toorua, and M. Vaiimene, 2014: An updated assessment of trends and variability in total and extreme rainfall in the western Pacific. International Journal of Climatology, **34** (8), 2775-2791. http://dx.doi.org/10.1002/joc.3874
- 62. Gingerich, S.B., V. Keener, and M.L. Finucane, 2015: Climate Trends and Projections for Guam. East-West Center and USGS, Honolulu, HI, 2 pp. <u>http://www. pacificrisa.org/wp-content/uploads/2012/01/</u> Pacific-RISA-Guam-flyer.pdf
- 63. IPCC, 2013: Annex I: Atlas of global and regional climate projections. Climate Change 2013: The Physical Science Basis. Contribution of Working Group I to the Fifth Assessment Report of the Intergovernmental Panel on Climate Change. Stocker, T.F., D. Qin, G.-K. Plattner, M. Tignor, S.K. Allen, J. Boschung, A. Nauels, Y. Xia, V. Bex, and P.M. Midgley, Eds. Cambridge University Press, Cambridge, United Kingdom and New York, NY, USA, 1311–1394. <u>http://</u>dx.doi.org/10.1017/CBO9781107415324.029

- 64. Easterling, D.R., K.E. Kunkel, J.R. Arnold, T. Knutson, A.N. LeGrande, L.R. Leung, R.S. Vose, D.E. Waliser, and M.F. Wehner, 2017: Precipitation change in the United States. Climate Science Special Report: Fourth National Climate Assessment, Volume I. Wuebbles, D.J., D.W. Fahey, K.A. Hibbard, D.J. Dokken, B.C. Stewart, and T.K. Maycock, Eds. U.S. Global Change Research Program, Washington, DC, USA, 207-230. http://dx.doi.org/10.7930/J0H993CC
- Wehner, M.F., J.R. Arnold, T. Knutson, K.E. Kunkel, and A.N. LeGrande, 2017: Droughts, floods, and wildfires. *Climate Science Special Report: Fourth National Climate Assessment, Volume I. Wuebbles, D.J., D.W.* Fahey, K.A. Hibbard, D.J. Dokken, B.C. Stewart, and T.K. Maycock, Eds. U.S. Global Change Research Program, Washington, DC, USA, 231-256. <u>http://</u> dx.doi.org/10.7930/J0CJ8BNN
- 66. Kruk, M.C., A.M. Lorrey, G.M. Griffiths, M. Lander, E.J. Gibney, H.J. Diamond, and J.J. Marra, 2015: On the state of the knowledge of rainfall extremes in the western and northern Pacific basin. International Journal of Climatology, **35** (3), 321-336. <u>http://dx.doi. org/10.1002/joc.3990</u>
- 67. Oki, D.S., S.B. Gingerich, and R.L. Whitehead, 1999: Hawaii. Ground Water Atlas of the United States, Segment 13, Alaska, Hawaii, Puerto Rico, and the U.S. Virgin Islands. Miller, J.A., R.L. Whitehead, S.B. Gingerich, D.S. Oki, and P.G. Olcott, Eds. U.S. Geological Survey, Reston, VA, N12-N22, N36. <u>https://</u> pubs.er.usgs.gov/publication/ha730N
- Campbell, J., 2014: Development, global change and traditional food security in Pacific Island countries. *Regional Environmental Change*, **15**, 1313-1324. <u>http://</u> dx.doi.org/10.1007/s10113-014-0697-6
- Bailey, R.T., K. Barnes, and C.D. Wallace, 2016: Predicting future groundwater resources of coral atoll islands. Hydrological Processes, **30** (13), 2092-2105. http://dx.doi.org/10.1002/hyp.10781
- 70. Taylor, M., A. McGregor, and B. Dawson, Eds., 2016: Vulnerability of Pacific Island Agriculture and Forestry to Climate Change. Pacific Community (SPC), Noumea Cedex, New Caledonia, 559 pp. <u>http://www. pacificfarmers.com/wp-content/uploads/2016/07/ Vulnerability-of-Pacific-Island-agriculture-andforestry-to-climate-change.pdf</u>

- Cvitanovic, C., S. Crimp, A. Fleming, J. Bell, M. Howden, A.J. Hobday, M. Taylor, and R. Cunningham, 2016: Linking adaptation science to action to build food secure Pacific Island communities. *Climate Risk Management*, **11**, 53-62. <u>http://dx.doi.org/10.1016/j.</u> crm.2016.01.003
- Hawai'i Fresh Water Initiative, 2015: A Blueprint for Action: Water Security for an Uncertain Future 2016-2018. Hawai'i Community Foundation, Honolulu, HI, 23 pp. <u>https://bit.ly/2B8kZdU</u>
- 73. One World One Water, 2017: Hawaii Drought Plan: 2017 Update. State of Hawaii, Department of Land and Natural Resources, Honolulu, HI, 131 pp. <u>http://</u> files.hawaii.gov/dlnr/cwrm/planning/HDP2017.pdf
- 74. McGarth, C., 2010: Renewable Desalination Market Analysis: Oceania, South Africa, Middle East & North Africa. ProDes Project and Aquamarine Power Ltd, Munich, Germany, 91 pp. <u>http://www.prodes-project.</u> org/fileadmin/Files/Export_Market_Analysis.pdf
- 75. Freshwater, A. and D. Talagi, 2010: Desalination in Pacific Island Countries. A Preliminary Overview. SOPAC Technical Report 437. South Pacific Applied Geoscience Commission (SOPAC), Suva, Fiji, 49 pp. <u>https://gsd.spc.int/sopac/docs/SOPAC%20</u> <u>Technical%20Report%20437%20Desalination%20</u> for%20Pacific%20Island%20Countries.pdf
- 76. Oki, D.S., 2004: Trends in Streamflow Characteristics at Long-Term Gaging Stations, Hawaii. 2004-5080, USGS Scientific Investigations Report 2004-5080. U.S. Geological Survey, Reston, VA, 116 pp. <u>https://</u> pubs.usgs.gov/sir/2004/5080/
- Giambelluca, T.W., Q. Chen, A.G. Frazier, J.P. Price, Y.-L. Chen, P.-S. Chu, J.K. Eischeid, and D.M. Delparte, 2013: Online rainfall atlas of Hawai'i. Bulletin of the American Meteorological Society, 94 (3), 313-316. http://dx.doi.org/10.1175/BAMS-D-11-00228.1
- 78. CDM Smith, 2016: 2016 Water Master Plan. Honolulu Board of Water Supply, Honolulu, HI, various pp. <u>http://www.boardofwatersupply.com/bws/media/</u> <u>files/water-master-plan-final-2016-10.pdf</u>
- 79. Brown and Caldwell, 2016: Technical Memorandum #1: Impacts of Climate Change on Honolulu Water Supplies and Planning Strategies for Mitigation—Understanding Future Climate, Demand, and Land Use Projections for the Island of Oahu. 53 pp.

- Loope, L.L., 1998: Hawaii and the Pacific Islands. Status and Trends of the Nation's Biological Resources. Mac, M.J., P.A. Opler, C.E.P. Haecker, and P.D. Doran, Eds. U.S. Department of the Interior, U.S. Geological Survey, National Wetlands Research Center, Washington, DC, 747-774 pp. <u>http://www. nwrc.usgs.gov/sandt/Hawaii.pdf</u>
- 81. Staples, G.W. and R.H. Cowie, Eds., 2001: Hawaii's Invasive Species: A Guide to Invasive Plants and Animals in the Hawaiian Islands. Bishop Museum Press, Honolulu, HI, 114 pp.
- Jacobi, J.D., J.P. Price, L.B. Fortini, G. 'Ohukani'ohi'a III, Samuel M., and P. Berkowitz, 2017: Baseline land cover. Baseline and Projected Future Carbon Storage and Carbon Fluxes in Ecosystems of Hawai'i. Selmants, P.C., C.P. Giardina, J.D. Jacobi, and Z. Zhu, Eds. U.S. Geological Survey, Reston, VA, 9-20. <u>http://pubs. er.usgs.gov/publication/pp1834</u>
- Reynolds, M.H., K.N. Courtot, P. Berkowitz, C.D. Storlazzi, J. Moore, and E. Flint, 2015: Will the effects of sea-level rise create ecological traps for Pacific island seabirds? PLOS ONE, **10** (9), e0136773. <u>http:// dx.doi.org/10.1371/journal.pone.0136773</u>
- 84. Wagner, D. and D. Polhemus, Eds., 2016: Climate Change Vulnerability Assessment for the Papahānaumokuākea Marine National Monument. Marine Sanctuaries Conservation. Marine Sanctuaries Conservation Series ONMS-16-03. NOAA, Office of National Marine Sanctuaries, Silver Spring, MD, 89 pp. <u>https://nmssanctuaries.blob.core.windows.</u> <u>net/sanctuaries-prod/media/archive/science/</u> <u>conservation/pdfs/pmnm-climate-change.pdf</u>
- Victor, S., Y. Golbuu, E. Wolanski, and R.H. Richmond, 2004: Fine sediment trapping in two mangrovefringed estuaries exposed to contrasting landuse intensity, Palau, Micronesia. Wetlands Ecology and Management, 12 (4), 277-283. <u>http://dx.doi.org/10.1007/s11273-005-8319-1</u>
- Donato, D.C., J.B. Kauffman, R.A. Mackenzie, A. Ainsworth, and A.Z. Pfleeger, 2012: Whole-island carbon stocks in the tropical Pacific: Implications for mangrove conservation and upland restoration. Journal of Environmental Management, 97 (Suppl. C), 89-96. <u>http://dx.doi.org/10.1016/j.jenvman.2011.12.004</u>

- 87. Gilman, E., J. Ellison, and R. Coleman, 2006: Assessment of mangrove response to projected relative sea-level rise and recent historical reconstruction of shoreline position. *Environmental Monitoring and Assessment*, **124** (1-3), 105-130. <u>http://</u> dx.doi.org/10.1007/s10661-006-9212-y
- 88. Gilman, E.L., J. Ellison, N.C. Duke, and C. Field, 2008: Threats to mangroves from climate change and adaptation options: A review. Aquatic Botany, 89 (2), 237-250. <u>http://dx.doi.org/10.1016/j. aquabot.2007.12.009</u>
- 89. Ziegler, A.C., 2002: Hawaiian Natural History, Ecology, and Evolution. University of Hawaii Press, 477 pp.
- 90. Fortini, L.B., 2016: Final Project Report for "Expanding a Dynamic Model of Species Vulnerability to Climate Change for Hawai`i and Other Pacific Island Ecosystems." Honolulu, HI. <u>https://www.usgs.gov/ centers/pierc/science/expanding-dynamic-modelspecies-vulnerability-climate-change-hawai-i-andother?qt-science_center_objects=4#qt-science_ center_objects</u>
- 91. Camp, R.J., S.P. Berkowitz, K. Brinck, J.D. Jacobi, J.P. Price, and L.B. Fortini, 2018: Potential Impacts of Projected Climate Change on Vegetation-Management Strategies in Hawai'i Volcanoes National Park. Scientific Investigations Report 2018-5012. USGS Pacific Islands Climate Science Center, Manoa, HI, 151 pp. http://dx.doi.org/10.3133/sir20185012
- 92. Lo, R., n.d.: Personal communication with the Chief of Natural Resource Mangement at Hawai'i Volcanoes National Park National Park Service.
- 93. Kleinbauer, I., S. Dullinger, J. Peterseil, and F. Essl, 2010: Climate change might drive the invasive tree *Robinia pseudacacia* into nature reserves and endangered habitats. Biological Conservation, **143** (2), 382-390. http://dx.doi.org/10.1016/j.biocon.2009.10.024
- 94. Mainka, S.A. and G.W. Howard, 2010: Climate change and invasive species: double jeopardy. *Integrative Zoology*, **5** (2), 102-111. <u>http://dx.doi.org/10.1111/j.1749-4877.2010.00193.x</u>
- 95. Bell, J. and M. Taylor, 2015: Building Climate-Resilient Food Systems for Pacific Islands. 2015-15, Program Report 2015-15. WorldFish, Penang, Malaysia. <u>http://</u> pubs.iclarm.net/resource_centre/2015-15.pdf

- 96. Friday, J.B., K. Friday, and C. Elevitch, 2017: Appendix A: Regional summaries: Hawaii and the U.S.-Affiliated Pacific Islands. Agroforestry: Enhancing Resiliency in U.S. Agricultural Landscapes Under Changing Conditions. Schoeneberger, M.M., G. Bentrup, and T. Patel-Weynand, Eds. U.S. Department of Agriculture, Forest Service, Washington, DC, 147-153. <u>https://</u> www.fs.usda.gov/treesearch/pubs/55775
- Liao, W., C.T. Atkinson, D.A. LaPointe, and M.D. Samuel, 2017: Mitigating future avian malaria threats to Hawaiian forest birds from climate change. PLOS ONE, **12** (1), e0168880. <u>http://dx.doi.org/10.1371/journal.pone.0168880</u>
- 98. Bassiouni, M., 2016: Development of Statistical Methods to Estimate Baseline and Future Low-Flow Characteristics of Ungaged Streams in Hawai'i. USGS Pacific Islands Water Science Center. <u>https://www.sciencebase.gov/catalog/</u> item/58502aaee4b0f17c5d2512d1
- Walter, R.P., J.D. Hogan, M.J. Blum, R.B. Gagne, E.F. Hain, J.F. Gilliam, and P.B. McIntyre, 2012: Climate change and conservation of endemic amphidromous fishes in Hawaiian streams. *Endangered Species Research*, 16, 261-272. http://dx.doi.org/10.3354/esr00404
- 100. Gregg, R.M., 2018: Hawaiian Islands Climate Vulnerability and Adaptation Synthesis. EcoAdapt, Bainbridge, Island, WA, 278 pp. <u>https://www. cakex.org/documents/hawaiian-islands-climate-</u>vulnerability-and-adaptation-synthesis
- 101. Bremer, L.L., L. Mandle, C. Trauernicht, P.a. Pascua, H.L. McMillen, K. Burnett, C.A. Wada, N. Kurashima, S.A. Quazi, T. Giambelluca, P. Chock, and T. Ticktin, 2018: Bringing multiple values to the table: Assessing future land-use and climate change in North Kona, Hawai'i. Ecology and Society, **23** (1), 33. <u>http://dx.doi. org/10.5751/ES-09936-230133</u>
- 102. Nerem, R.S., B.D. Beckley, J.T. Fasullo, B.D. Hamlington, D. Masters, and G.T. Mitchum, 2018: Climate-changedriven accelerated sea-level rise detected in the altimeter era. Proceedings of the National Academy of Sciences of the United States of America, **115** (9), 2022-2025. <u>http://dx.doi.org/10.1073/pnas.1717312115</u>
- 103. Dangendorf, S., M. Marcos, G. Wöppelmann, C.P. Conrad, T. Frederikse, and R. Riva, 2017: Reassessment of 20th century global mean sea level rise. Proceedings of the National Academy of Sciences of the United States of America, **114** (23), 5946-5951. <u>http://dx.doi. org/10.1073/pnas.1616007114</u>

- 104. Constable, A.L., 2017: Climate change and migration in the Pacific: Options for Tuvalu and the Marshall Islands. Regional Environmental Change, 17 (4), 1029-1038. <u>http://dx.doi.org/10.1007/s10113-016-1004-5</u>
- 105. Sweet, W.V., R. Horton, R.E. Kopp, A.N. LeGrande, and A. Romanou, 2017: Sea level rise. Climate Science Special Report: Fourth National Climate Assessment, Volume I. Wuebbles, D.J., D.W. Fahey, K.A. Hibbard, D.J. Dokken, B.C. Stewart, and T.K. Maycock, Eds. U.S. Global Change Research Program, Washington, DC, USA, 333-363. <u>http://dx.doi.org/10.7930/J0VM49F2</u>
- 106. IPCC, 2013: Climate Change 2013: The Physical Science Basis. Contribution of Working Group I to the Fifth Assessment Report of the Intergovernmental Panel on Climate Change. Stocker, T.F., D. Qin, G.-K. Plattner, M. Tignor, S.K. Allen, J. Boschung, A. Nauels, Y. Xia, V. Bex, and P.M. Midgley, Eds. Cambridge University Press, Cambridge, UK and New York, NY, 1535 pp. http://www.climatechange2013.org/report/
- 107. DeConto, R.M. and D. Pollard, 2016: Contribution of Antarctica to past and future sea-level rise. Nature, 531 (7596), 591-597. <u>http://dx.doi.org/10.1038/</u> <u>nature17145</u>
- 108. Khazendar, A., E. Rignot, D.M. Schroeder, H. Seroussi, M.P. Schodlok, B. Scheuchl, J. Mouginot, T.C. Sutterley, and I. Velicogna, 2016: Rapid submarine ice melting in the grounding zones of ice shelves in West Antarctica. Nature Communications, 7, 13243. <u>http:// dx.doi.org/10.1038/ncomms13243</u>
- 109. Scheuchl, B., J. Mouginot, E. Rignot, M. Morlighem, and A. Khazendar, 2016: Grounding line retreat of Pope, Smith, and Kohler Glaciers, West Antarctica, measured with Sentinel-1a radar interferometry data. *Geophysical Research Letters*, **43** (16), 8572–8579. http://dx.doi.org/10.1002/2016GL069287
- Tedesco, M., S. Doherty, X. Fettweis, P. Alexander, J. Jeyaratnam, and J. Stroeve, 2016: The darkening of the Greenland ice sheet: Trends, drivers, and projections (1981–2100). The Cryosphere, **10** (2), 477-496. <u>http://</u>dx.doi.org/10.5194/tc-10-477-2016
- 111. Ciraci, E., I. Velicogna, J.M. Wahr, and S.C. Swenson, 2015: Mass loss of glaciers and ice caps from GRACE during 2002-2015. In 2015 American Geophysical Union (AGU) Fall Meeting, San Francisco, CA, December 2015. American Geophysical Union. https://agu.confex.com/agu/fm15/meetingapp. cgi/Paper/74083

- 112. Cheng, L. and J. Zhu, 2018: 2017 was the warmest year on record for the global ocean. Advances in Atmospheric Sciences, **35** (3), 261-263. <u>http://dx.doi.org/10.1007/s00376-018-8011-z</u>
- Gleckler, P.J., P.J. Durack, R.J. Stouffer, G.C. Johnson, and C.E. Forest, 2016: Industrial-era global ocean heat uptake doubles in recent decades. *Nature Climate Change*, 6 (4), 394-398. <u>http://dx.doi.org/10.1038/</u> nclimate2915
- 114. Le Bars, D., S. Drijfhout, and H. de Vries, 2017: A highend sea level rise probabilistic projection including rapid Antarctic ice sheet mass loss. *Environmental Research Letters*, **12** (4), 044013. <u>http://dx.doi.org/10.1088/1748-9326/aa6512</u>
- 115. Chowdhury, M.R., A.G. Barnston, C.C. Guard, S. Duncan, T.A. Schroeder, and P.S. Chu, 2010: Sea-level variability and change in the US-affiliated Pacific Islands: Understanding the high sea levels during 2006–2008. Weather, 65 (10), 263-268. <u>http://dx.doi.org/10.1002/wea.468</u>
- 116. Kopp, R.E., R.M. Horton, C.M. Little, J.X. Mitrovica, M. Oppenheimer, D.J. Rasmussen, B.H. Strauss, and C. Tebaldi, 2014: Probabilistic 21st and 22nd century sea-level projections at a global network of tidegauge sites. *Earth's Future*, **2** (8), 383-406. <u>http:// dx.doi.org/10.1002/2014EF000239</u>
- Dieng, H.B., A. Cazenave, B. Meyssignac, and M. Ablain, 2017: New estimate of the current rate of sea level rise from a sea level budget approach. *Geophysical Research Letters*, 44 (8), 3744–3751. <u>http://dx.doi.</u> <u>org/10.1002/2017GL073308</u>
- 118. Knutti, R. and J. Sedláček, 2013: Robustness and uncertainties in the new CMIP5 climate model projections. Nature Climate Change, 3 (4), 369-373. <u>http://dx.doi.org/10.1038/nclimate1716</u>
- 119. Hernández-Delgado, E.A., 2015: The emerging threats of climate change on tropical coastal ecosystem services, public health, local economies and livelihood sustainability of small islands: Cumulative impacts and synergies. *Marine Pollution Bulletin*, **101** (1), 5-28. http://dx.doi.org/10.1016/j.marpolbul.2015.09.018
- 120. Hawaii Office of Planning, 2012: Increased Food Security and Food Self-Sufficiency Strategy. Hawaii Department of Business Economic Development & Tourism, Office of Planning, Honolulu, HI, 47 pp. <u>http://files.hawaii.gov/dbedt/op/spb/</u> INCREASED_FOOD_SECURITY_AND_FOOD_ SELF_SUFFICIENCY_STRATEGY.pdf

- 121. State of Hawai'i, 2017: Sustainable Hawai'i Initiative, Honolulu, HI, last modified 2017. <u>http://governor.</u> hawaii.gov/sustainable-hawaii-initiative/
- 122. Barnett, J. and S.J. O'Neill, 2012: Islands, resettlement and adaptation. Nature Climate Change, **2** (1), 8-10. http://dx.doi.org/10.1038/nclimate1334
- 123. Bell, J.D., A. Ganachaud, P.C. Gehrke, S.P. Griffiths, A.J. Hobday, O. Hoegh-Guldberg, J.E. Johnson, R. Le Borgne, P. Lehodey, J.M. Lough, R.J. Matear, T.D. Pickering, M.S. Pratchett, A.S. Gupta, I. Senina, and M. Waycott, 2013: Mixed responses of tropical Pacific fisheries and aquaculture to climate change. Nature Climate Change, 3 (6), 591-599. <u>http://dx.doi.</u> org/10.1038/nclimate1838
- 124. Hoegh-Guldberg, O., 1999: Climate change, coral bleaching and the future of the world's coral reefs. Marine & Freshwater Research, 50 (8), 839-866. http://dx.doi.org/10.1071/MF99078
- 125. Doney, S.C., V.J. Fabry, R.A. Feely, and J.A. Kleypas, 2009: Ocean acidification: The other CO₂ problem. *Annual Review of Marine Science*, **1**(1), 169-192. <u>http://</u> <u>dx.doi.org/10.1146/annurev.marine.010908.163834</u>
- 126. Pandolfi, J.M., S.R. Connolly, D.J. Marshall, and A.L. Cohen, 2011: Projecting coral reef futures under global warming and ocean acidification. *Science*, **333** (6041), 418-422. http://dx.doi.org/10.1126/science.1204794
- 127. Field, M.E., S.A. Cochran, J.B. Logan, and C.D. Storlazzi, Eds., 2008: The Coral Reef of South Moloka'i, Hawai'i; Portrait of a Sediment-Threatened Fringing Reef. USGS Scientific Investigation Report 2007-5101. U.S. Geological Survey, Reston, VA, 180 pp. <u>https://</u>pubs.usgs.gov/sir/2007/5101/
- 128. The Nature Conservancy, 2017: Coral Reef Module: Overfishing and Destructive Fishing Threats. The Nature Conservancy, Reef Resilience, last modified 2017. <u>http://www.reefresilience.</u> org/coral-reefs/stressors/local-stressors/ overfishing-and-destructive-fishing-threats/
- 129. Woodworth-Jefcoats, P.A., J.J. Polovina, and J.C. Drazen, 2016: Climate change is projected to reduce carrying capacity and redistribute species richness in North Pacific pelagic marine ecosystems. *Global Change Biology*, **23** (3), 1000-1008. <u>http://dx.doi.org/10.1111/gcb.13471</u>

- 130. Quataert, E., C. Storlazzi, A. van Rooijen, O. Cheriton, and A. van Dongeren, 2015: The influence of coral reefs and climate change on wave-driven flooding of tropical coastlines. Geophysical Research Letters, 42 (15), 6407–6415. <u>http://dx.doi.org/10.1002/2015GL064861</u>
- Lee, T. and M.J. McPhaden, 2010: Increasing intensity of El Niño in the central-equatorial Pacific. Geophysical Research Letters, 37 (14), L14603. <u>http://</u> <u>dx.doi.org/10.1029/2010GL044007</u>
- Deser, C., M.A. Alexander, S.-P. Xie, and A.S. Phillips, 2010: Sea surface temperature variability: Patterns and mechanisms. Annual Review of Marine Science, 2 (1), 115-143. <u>http://dx.doi.org/10.1146/</u> annurev-marine-120408-151453
- 133. Hamlington, B.D., S.H. Cheon, P.R. Thompson, M.A. Merrifield, R.S. Nerem, R.R. Leben, and K.Y. Kim, 2016: An ongoing shift in Pacific Ocean sea level. Journal of Geophysical Research Oceans, **121** (7), 5084-5097. http://dx.doi.org/10.1002/2016JC011815
- 134. Erikson, L.H., C.A. Hegermiller, P.L. Barnard, P. Ruggiero, and M. van Ormondt, 2015: Projected wave conditions in the Eastern North Pacific under the influence of two CMIP5 climate scenarios. Ocean Modelling, 96 (Part 1), 171-185. <u>http://dx.doi.org/10.1016/j.ocemod.2015.07.004</u>
- Barnard, P.L., A.D. Short, M.D. Harley, K.D. Splinter, S. Vitousek, I.L. Turner, J. Allan, M. Banno, K.R. Bryan, A. Doria, J.E. Hansen, S. Kato, Y. Kuriyama, E. Randall-Goodwin, P. Ruggiero, I.J. Walker, and D.K. Heathfield, 2015: Coastal vulnerability across the Pacific dominated by El Niño/Southern Oscillation. Nature Geoscience, 8 (10), 801-807. <u>http://dx.doi.</u> org/10.1038/ngeo2539
- 136. Raymundo, L.J., D. Burdick, V.A. Lapacek, R. Miller, and V. Brown, 2017: Anomalous temperatures and extreme tides: Guam staghorn Acropora succumb to a double threat. Marine Ecology Progress Series, **564**, 47-55. http://dx.doi.org/10.3354/meps12005
- 137. Fletcher, C.H., 2016: "IUCN: We need public service announcements about climate change." Honolulu Civil Beat, 6 Sep 2016. <u>http://www.civilbeat.</u> <u>org/2016/09/iucn-we-need-public-service-</u> announcements-about-climate-change/

- 138. KHON Web Staff, 2015: HECO lifts power conservation amid hot, muggy conditions. KHON2 (Nexstar Broadcasting), Honolulu, HI, last modified August 20, 2015. <u>https://www.khon2.com/news/local-news/ heco-lifts-power-conservation-amid-hot-muggyconditions/1025558794</u>
- 139. NOAA Central Pacific Hurricane Center, 2015: Historic Hurricane Season–2015 Summary for the Central Pacific Basin [media advisory]. NOAA Central Pacific Hurricane Center, Honolulu, HI. <u>http:// www.prh.noaa.gov/hnl/pages/examples/2015_</u> HurricaneSeasonSummary_MediaAdvisory.pdf
- 140. Cai, W., M. Lengaigne, S. Borlace, M. Collins, T. Cowan, M.J. McPhaden, A. Timmermann, S. Power, J. Brown, C. Menkes, A. Ngari, E.M. Vincent, and M.J. Widlansky, 2012: More extreme swings of the South Pacific convergence zone due to greenhouse warming. Nature, 488 (7411), 365-369. <u>http://dx.doi.org/10.1038/nature11358</u>
- 141. Garza, J.A., P.-S. Chu, C.W. Norton, and T.A. Schroeder, 2012: Changes of the prevailing trade winds over the islands of Hawaii and the North Pacific. Journal of Geophysical Research, **117** (D11), D11109. <u>http://dx.doi.org/10.1029/2011JD016888</u>
- 142. Marra, J.J. and M.C. Kruk, 2017: State of Environmental Conditions in Hawaii and the U.S. Affiliated Pacific Islands Under a Changing Climate: 2017. NOAA National Centers for Environmental Information (NCEI), 82 pp. <u>https://statesummaries.ncics.</u> org/sites/default/files/pdfs/PI_State_of_the_ Environment_2017.pdf
- 143. IPCC, 2000: Special Report on Emissions Scenarios. A Special Report of Working Group III of the Intergovernmental Panel on Climate Change. Nakicenovic, N. and R. Swart, Eds. Cambridge University Press, Cambridge, UK, 570 pp. <u>http:// www.ipcc.ch/ipccreports/sres/emission/ index.php?idp=0</u>
- 144. Baker, N., M. Beger, C. McClennen, A. Ishoda, and F. Edwards, 2011: Reimaanlok: A national framework for conservation area planning in the Marshall Islands. *Journal of Marine Biology*, 2011, 273034. <u>http://dx.doi.org/10.1155/2011/273034</u>

- 145. Wongbusarakum, S. and B. Pomeroy, 2008: SEM-Pasifika: Socio-economic Monitoring Guidelines for Coastal Managers in Pacific Island Countries. Secretariat of the Pacific Regional Environment Programme, Apia, Samoa, 137 pp. <u>https://www. conservationgateway.org/ExternalLinks/Pages/</u> sem-pasifika-socioeconomi.aspx
- 146. McNamara, K.E., 2013: Taking stock of communitybased climate-change adaptation projects in the Pacific: Climate change adaptation in the Pacific. Asia Pacific Viewpoint, **54** (3), 398-405. <u>http://dx.doi.org/10.1111/apv.12033</u>
- 147. Kellogg Brown and Root Pty. Ltd and N. KBR.com, 2012: Strengthening the Capacity of Pacific Developing Member Countries to Respond to Climate Change (Phase 1). 7394-REG. <u>https://www.adb.org/sites/ default/files/project-document/81228/43071-012-tcr.pdf</u>
- 148. Pohnpei State, 2015: Pohnpei Joint State Action Plan for Disaster Risk Management and Climate Change. Federated States of Micronesia, 87 pp. <u>http://bsrp.</u> gsd.spc.int/wp-content/uploads/2017/08/JSAPreport_web-1.pdf
- 149. Government of Palau, 2015: Palau Climate Change Policy: For Climate and Disaster Resilient Low Emissions Development. Office of the President, Koror, Palau, 30 pp. <u>http://ccprojects.gsd.spc.int/</u><u>wp-content/uploads/2016/07/2.-Palau-Climate-Change-Policy.pdf</u>
- 150. Greene, R. and R. Skeele, 2014: Climate Change Vulnerability Assessment for the Island of Saipan, CNMI. Prepared for CNMI Office of the Governor, Division of Coastal Resources Management, Saipan, Commonwealth of the Northern Mariana Islands, 95 pp. <u>https://sablan.house.gov/sites/sablan.house. gov/files/documents/Climate%20Change%20</u> <u>Vulnerability%20Assessment%20For%20the%20</u> <u>Island%20of%20Saipan,%20CNMI.pdf</u>
- 151. RMI, 2011: National Climate Change Policy Framework. Republic of the Marshall Islands (RMI), 29 pp. <u>https://www.sprep.org/attachments/Climate_Change/RMI_NCCP.pdf</u>
- 152. RMI, 2014: Republic of the Marshall Islands Joint National Action Plan for Climate Change Adaptation & Disaster Risk Management 2014–2018. Republic of the Marshall Islands (RMI), 56 pp. <u>https://pafpnet.</u> <u>spc.int/attachments/article/782/RMI-JNAP-CCA-DRM-2014-18.pdf</u>

- 153. Pelagics Plan Team and Council Staff, 2015: Pelagic Fisheries of the Western Pacific Region: 2013 Annual Report. NOAA, NMFS, Western Pacific Regional, Honolulu, HI, 309 pp. <u>http://www.wpcouncil.org/ wp-content/uploads/2013/03/2013-Pelagics-Annual-Report_Final.pdf</u>
- 154. Henson, S.A., C. Beaulieu, T. Ilyina, J.G. John, M. Long, R. Séférian, J. Tjiputra, and J.L. Sarmiento, 2017: Rapid emergence of climate change in environmental drivers of marine ecosystems. Nature Communications, 8, 14682. http://dx.doi.org/10.1038/ncomms14682
- 155. Schmidtko, S., L. Stramma, and M. Visbeck, 2017: Decline in global oceanic oxygen content during the past five decades. *Nature*, **542** (7641), 335-339. <u>http://</u> dx.doi.org/10.1038/nature21399
- 156. Brainard, R.E., T. Oliver, M.J. McPhaden, A. Cohen, R. Venegas, A. Heenan, B. Vargas-Angel, R. Rotjan, S. Mangubhai, E. Flint, and S.A. Hunter, 2018: Ecological impacts of the 2015/16 El Niño in the central equatorial Pacific [in "Explaining Extreme Events of 2016 from a Climate Perspective"]. Bulletin of the American Meteorological Society, **99** (1), S21-S26. http://dx.doi.org/10.1175/BAMS-D-17-0128.1
- 157. Rosinski, A., W. Walsh, T.A. Oliver, I. Williams, J. Gove, K. Gorospe, C. Birkeland, D. White, and E. Conklin, 2017: Coral Bleaching Recovery Plan: Identifying Management Responses to Promote Coral Recovery in Hawai'i. University of Hawai'i, Coral Bleaching Recovery Steering Committee, Honolulu, HI, 47 pp. <u>http://dlnr.hawaii. gov/reefresponse/current-rapid-responses/ coral-bleaching-recovery-plan/</u>
- 158. Hughes, T.P., J.T. Kerry, M. Álvarez-Noriega, J.G. Álvarez-Romero, K.D. Anderson, A.H. Baird, R.C. Babcock, M. Beger, D.R. Bellwood, R. Berkelmans, T.C. Bridge, I.R. Butler, M. Byrne, N.E. Cantin, S. Comeau, S.R. Connolly, G.S. Cumming, S.J. Dalton, G. Diaz-Pulido, C.M. Eakin, W.F. Figueira, J.P. Gilmour, H.B. Harrison, S.F. Heron, A.S. Hoey, J.-P.A. Hobbs, M.O. Hoogenboom, E.V. Kennedy, C.-Y. Kuo, J.M. Lough, R.J. Lowe, G. Liu, M.T. McCulloch, H.A. Malcolm, M.J. McWilliam, J.M. Pandolfi, R.J. Pears, M.S. Pratchett, V. Schoepf, T. Simpson, W.J. Skirving, B. Sommer, G. Torda, D.R. Wachenfeld, B.L. Willis, and S.K. Wilson, 2017: Global warming and recurrent mass bleaching of corals. Nature, **543** (7645), 373-377. <u>http://dx.doi. org/10.1038/nature21707</u>

- 159. Doney, S.C., M. Ruckelshaus, J.E. Duffy, J.P. Barry, F. Chan, C.A. English, H.M. Galindo, J.M. Grebmeier, A.B. Hollowed, N. Knowlton, J. Polovina, N.N. Rabalais, W.J. Sydeman, and L.D. Talley, 2012: Climate change impacts on marine ecosystems. *Annual Review of Marine Science*, 4, 11-37. <u>http://dx.doi.org/10.1146/annurev-marine-041911-111611</u>
- 160. Prouty, N.G., A. Cohen, K.K. Yates, C.D. Storlazzi, P.W. Swarzenski, and D. White, 2017: Vulnerability of coral reefs to bioerosion from land-based source of pollution. *Journal of Geophysical Research Oceans*, **122** (12), 9319-9331. <u>http://dx.doi. org/10.1002/2017JC013264</u>
- 161. Ricke, K.L., J.C. Orr, K. Schneider, and K. Caldeira, 2013: Risks to coral reefs from ocean carbonate chemistry changes in recent earth system model projections. *Environmental Research Letters*, 8 (3), 034003. <u>http://</u> dx.doi.org/10.1088/1748-9326/8/3/034003
- 162. EPA, 2017: Multi-model Framework for Quantitative Sectoral Impacts Analysis: A Technical Report for the Fourth National Climate Assessment. EPA 430-R-17-001. U.S. Environmental Protection Agency (EPA), Washington, DC, 271 pp. <u>https:// cfpub.epa.gov/si/si_public_record_Report.</u> cfm?dirEntryId=335095
- 163. Asch, R.G., W.W.L. Cheung, and G. Reygondeau, 2018: Future marine ecosystem drivers, biodiversity, and fisheries maximum catch potential in Pacific Island countries and territories under climate change. Marine Policy, 88, 285-294. <u>http://dx.doi.</u> org/10.1016/j.marpol.2017.08.015
- 164. Barkley, H.C., A.L. Cohen, D.C. McCorkle, and Y. Golbuu, 2017: Mechanisms and thresholds for pH tolerance in Palau corals. Journal of Experimental Marine Biology and Ecology, 489, 7-14. <u>http://dx.doi.org/10.1016/j.jembe.2017.01.003</u>
- 165. O'Leary, J.K., F. Micheli, L. Airoldi, C. Boch, G. De Leo, R. Elahi, F. Ferretti, N.A.J. Graham, S.Y. Litvin, N.H. Low, S. Lummis, K.J. Nickols, and J. Wong, 2017: The resilience of marine ecosystems to climatic disturbances. BioScience, 67 (3), 208-220. <u>http://</u> dx.doi.org/10.1093/biosci/biw161
- 166. Mumby, P.J., A.J. Edwards, J.E. Arias-González, K.C. Lindeman, P.G. Blackwell, A. Gall, M.I. Gorczynska, A.R. Harborne, C.L. Pescod, H. Renken, C.C.C. Wabnitz, and G. Llewellyn, 2004: Mangroves enhance the biomass of coral reef fish communities in the Caribbean. Nature, 427 (6974), 533-536. <u>http://dx.doi. org/10.1038/nature02286</u>

- 167. Cheung, W.W.L., V.W.Y. Lam, J.L. Sarmiento, K. Kearney, R. Watson, and D. Pauly, 2009: Projecting global marine biodiversity impacts under climate change scenarios. Fish and Fisheries, **10** (3), 235-251. http://dx.doi.org/10.1111/j.1467-2979.2008.00315.x
- 168. Cheung, W.W.L., V.W.Y. Lam, J.L. Sarmiento, K. Kearney, R. Watson, D. Zeller, and D. Pauly, 2010: Large-scale redistribution of maximum fisheries catch potential in the global ocean under climate change. Global Change Biology, 16 (1), 24-35. <u>http://</u>dx.doi.org/10.1111/j.1365-2486.2009.01995.x
- 169. Stock, C.A., J.G. John, R.R. Rykaczewski, R.G. Asch, W.W.L. Cheung, J.P. Dunne, K.D. Friedland, V.W.Y. Lam, J.L. Sarmiento, and R.A. Watson, 2017: Reconciling fisheries catch and ocean productivity. Proceedings of the National Academy of Sciences of the United States of America, **114** (8), E1441-E1449. <u>http://dx.doi. org/10.1073/pnas.1610238114</u>
- 170. Woodworth-Jefcoats, P.A., J.J. Polovina, J.P. Dunne, and J.L. Blanchard, 2013: Ecosystem size structure response to 21st century climate projection: Large fish abundance decreases in the central North Pacific and increases in the California Current. *Global Change Biology*, **19** (3), 724-733. <u>http://dx.doi. org/10.1111/gcb.12076</u>
- 171. Storlazzi, C.D., P. Berkowitz, M.H. Reynolds, and J.B. Logan, 2013: Forecasting the Impact of Storm Waves and Sea-Level Rise on Midway Atoll and Laysan Island Within the Papahānaumokuākea Marine National Monument—A Comparison of Passive Versus Dynamic Inundation Models. USGS Open-File Report 2013–1069. U.S. Geological Survey, Reston, VA, 78 pp. https://pubs.usgs.gov/of/2013/1069/
- van Oppen, M.J.H., R.D. Gates, L.L. Blackall, N. Cantin, L.J. Chakravarti, W.Y. Chan, C. Cormick, A. Crean, K. Damjanovic, H. Epstein, P.L. Harrison, T.A. Jones, M. Miller, R.J. Pears, L.M. Peplow, D.A. Raftos, B. Schaffelke, K. Stewart, G. Torda, D. Wachenfeld, A.R. Weeks, and H.M. Putnam, 2017: Shifting paradigms in restoration of the world's coral reefs. Global Change Biology, 23 (9), 3437-3448. <u>http://dx.doi. org/10.1111/gcb.13647</u>
- 173. Polovina, J.J. and P.A. Woodworth-Jefcoats, 2013: Fishery-induced changes in the subtropical Pacific pelagic ecosystem size structure: Observations and theory. PLOS ONE, **8** (4), e62341. <u>http://dx.doi.</u> org/10.1371/journal.pone.0062341

- 174. Steiner, C.E., 2015: A sea of warriors: Performing an identity of resilience and empowerment in the face of climate change in the Pacific. The Contemporary Pacific, 27 (1), 147-180. <u>http://scholarspace.manoa.</u> <u>hawaii.edu/bitstream/10125/38768/1/v27n1-147-180.pdf</u>
- 175. McNaught, R., O. Warrick, and A. Cooper, 2014: Communicating climate change for adaptation in rural communities: A Pacific study. Regional Environmental Change, **14** (4), 1491-1503. <u>http://</u> dx.doi.org/10.1007/s10113-014-0592-1
- 176. Akutagawa, M., E. Cole, T.P. Diaz, T.D. Gupta, C. Gupta, S. Kamakaala, M. Taualii, and A. Fa'anunu, 2016: Health Impact Assessment of the Proposed Mo'omomi Community-Based Subsistence Fishing Area. The Kohala Center, Kamuela, HI. <u>http://scholarspace.manoa.hawaii.edu/handle/10125/46016</u>
- 177. Kapua'ala Sproat, D., 2016: An indigenous people's right to environmental self-determination: Native Hawaiians and the struggle against climate change devastation. Stanford Environmental Law Journal, 35 (2), 157-220. <u>https://scholarspace.manoa.hawaii.edu/</u> bitstream/10125/46075/1/35StanEnvtlLJ157.pdf
- 178. Gillett, R., M. McCoy, L. Rodwell, and J. Tamate, 2001: Tuna: A Key Economic Resource in the Pacific Islands. Asian Development Bank, Manila, Philippines, 95 pp. <u>https://www.adb.org/publications/</u> tuna-key-economic-resource-pacific
- 179. SPREP, 2013: Adapting to Climate Change in the Pacific: The PACC [Pacific Adaptation to Climate Change] Programme. Secretariat of the Pacific Regional Environment Programme (SPREP) and United Nations Development Programme, Apia, Samoa, 42 pp. <u>http://</u> wedocs.unep.org/handle/20.500.11822/8948
- 180. Nunn, P.D., J. Runman, M. Falanruw, and R. Kumar, 2016: Culturally grounded responses to coastal change on islands in the Federated States of Micronesia, northwest Pacific Ocean. Regional Environmental Change, 4 (17), 959-971. <u>http://dx.doi.org/10.1007/ s10113-016-0950-2</u>
- 181. Barnett, J., 2011: Dangerous climate change in the Pacific Islands: Food production and food security. Regional Environmental Change, **11**, S229-S237. http://dx.doi.org/10.1007/s10113-010-0160-2

- 182. Ichiho, H.M., Y. Demei, S. Kuartei, and N. Aitaoto, 2013: An assessment of non-communicable diseases, diabetes, and related risk factors in the Republic of Palau: A systems perspective. Hawai'i Journal of Medicine & Public Health, 72 (5 Suppl 1), 98-105. <u>http://</u> www.ncbi.nlm.nih.gov/pmc/articles/PMC3689453/
- 183. Nuuhiwa, K., O. Lilly, M. Nobrega-Olivera, and M. Huihui, 2016: 'Aimalama: E Mauliauhonua– Readapting to Ancestral Knowledge for Survival. LAMA & Kama'aha Education Initiative, [Honolulu, HI], 15 pp. <u>http://www.aimalama.org/wp-content/ uploads/%CA%BBAimalama-%E2%80%93-E-Mauliauhonua.pdf</u>
- 184. Weir, T., L. Dovey, and D. Orcherton, 2017: Social and cultural issues raised by climate change in Pacific Island countries: An overview. *Regional Environmental Change*, **17** (4), 1017-1028. <u>http://dx.doi.org/10.1007/ s10113-016-1012-5</u>
- 185. Forest Peoples Programme, International Indigenous Forum on Biodiversity, and Secretariat of the Convention on Biological Diversity, 2016: Local Biodiversity Outlooks: Indigenous Peoples' and Local Communities' Contributions to the Implementation of the Strategic Plan for Biodiversity 2011-2020. A complement to the fourth edition of the Global Biodiversity Outlook. Moreton-in-Marsh, England, 79 pp. <u>https://www.cbd.int/gbo/gbo4/publication/ lbo-en.pdf</u>
- 186. Friedlander, A., K. Poepoe, K. Helm, P. Bartram, J. Maragos, and I. Abbott, 2000: Application of Hawaiian traditions to community-based fishery management. In Proceedings of the Ninth International Coral Reef Symposium, Bali, 23-27 Oct. 2000. Vol. 2. Moosa, M.K., S. Soemodihardjo, A. Soegiarto, K. Romimohtarto, A. Nontji, Soekarno, and Suharsono, Eds., 813-818. <u>http://citeseerx.ist.psu.edu/viewdoc/download?doi=10.1.1.603.5269&rep=rep1&type=pdf</u>
- 187. Poepoe, K.K., P.K. Bartram, and A.M. Friedlander, 2002: The use of traditional Hawaiian knowledge in the contemporary management of marine resources. Fisheries Centre Research Reports 11 (1), 328-339. <u>https://open.library.ubc.ca/media/download/</u> pdf/52383/1.0074793/1
- 188. Friday, K., V. Garcia, Jr., M. Haws, H. Manner, J. Marra, J.T. Potemra, and L. Rufus, 2017: Agroforestry in the Climate of the Marshall Islands, last modified 2017. <u>http://oos.soest.hawaii.edu/pacific-rcc/</u> Marshalls%20Agroforestry/site/

- 189. Lazrus, H., 2012: Sea change: Island communities and climate change. Annual Review of Anthropology, 41 (1), 285-301. <u>http://dx.doi.org/10.1146/annurev-anthro-092611-145730</u>
- 190. Barnett, J., M. Busse, and Asia Pacific Network for Global Change Research, 2002: Conclusions on resilience to climate variability in Pacific Island countries. Proceedings of the APN Workshop on Ethnographic Perspectives on Resilience to Climate Variability in Pacific Island Countries, Apia, Samoa, December 2001. Barnett, J. and M. Busse, Eds. Macmillan Brown Centre for Pacific Studies, Christchurch, NZ, 75-77.
- 191. Barnett, J. and W.N. Adger, 2007: Climate change, human security and violent conflict. Political Geography, 26 (6), 639-655. <u>http://dx.doi.</u> org/10.1016/j.polgeo.2007.03.003
- 192. Padgett, G., 2005: Monthly Global Tropical Cyclone Summary: February 2005. Australian Severe Weather, [Sydney, Australia]. <u>http://www.australiasevereweather.com/cyclones/2005/</u> summ0502.htm
- 193. U. N. Disaster Assessment and Coordination (UNDAC) Team, 2005: Cook Islands and Tokelau: Tropical Cyclone Percy. OCHA Situation Report No. 5. U. N. Office for the Coordination of Humanitarian Affairs, Geneva, Switzerland. <u>https://reliefweb.int/report/ cook-islands/cook-islands-and-tokelau-tropicalcyclone-percy-ocha-situation-report-no-5</u>
- 194. Anthoff, D., R.J. Nicholls, and R.S.J. Tol, 2010: The economic impact of substantial sea-level rise. Mitigation and Adaptation Strategies for Global Change, **15** (4), 321-335. <u>http://dx.doi.org/10.1007/s11027-010-9220-7</u>
- 195. Nicholls, R.J. and R.S.J. Tol, 2006: Impacts and responses to sea-level rise: A global analysis of the SRES scenarios over the twenty-first century. Philosophical Transactions of the Royal Society A: Mathematical, Physical and Engineering Sciences, 364 (1841), 1073-1095. <u>http://dx.doi.org/10.1098/</u>rsta.2006.1754
- 196. World Bank, 2016: Climate and Disaster Resilience. World Bank-Pacific Possible, Washington, DC, 67 pp. <u>http://pubdocs.worldbank.org/</u> <u>en/720371469614841726/PACIFIC-POSSIBLE-</u> Climate.pdf

- 197. Barnett, J. and W.N. Adger, 2003: Climate dangers and atoll countries. *Climatic Change*, **61**(3), 321-337. <u>http://</u> <u>dx.doi.org/10.1023/B:CLIM.0000004559.08755.88</u>
- 198. Althor, G., J.E.M. Watson, and R.A. Fuller, 2016: Global mismatch between greenhouse gas emissions and the burden of climate change. *Scientific Reports*, **6**, 20281. http://dx.doi.org/10.1038/srep20281
- 199. ADB, 2013: The Economics of Climate Change in the Pacific. Asian Development Bank (ADB), Madaluyong City, Philippines, 85 pp. <u>https://www.adb.org/</u> <u>sites/default/files/publication/31136/economics-</u> <u>climate-change-pacific.pdf</u>
- 200. Stahl, S., 2010: Unprotected ground: The plight of vanishing island nations. New York International Law Review, **23** (1), 1-52.
- 201. Nurse, L.A., R.F. McLean, J. Agard, L.P. Briguglio, V. Duvat-Magnan, N. Pelesikoti, E. Tompkins, and A. Webb, 2014: Small islands. Climate Change 2014: Impacts, Adaptation, and Vulnerability. Part B: Regional Aspects. Contribution of Working Group II to the Fifth Assessment Report of the Intergovernmental Panel of Climate Change. Barros, V.R., C.B. Field, D.J. Dokken, M.D. Mastrandrea, K.J. Mach, T.E. Bilir, M. Chatterjee, K.L. Ebi, Y.O. Estrada, R.C. Genova, B. Girma, E.S. Kissel, A.N. Levy, S. MacCracken, P.R. Mastrandrea, and L.L. White, Eds. Cambridge University Press, Cambridge, United Kingdom and New York, NY, USA, 1613-1654.
- 202. Russell, L., 2011: Poverty, Climate Change and Health in Pacific Island Countries: Issues to Consider in Discussion, Debate and Policy Development. Menzies Centre for Health Policy, University of Sydney, Australia, 43 pp. <u>https://ses.library.usyd.edu.au/</u> handle/2123/9202
- 203. Piloting Climate Change Adaptation to Protect Human Health (PCCAPHH), 2015: Climate change and vector-borne Disease. Workshop on Climate change and vector-borne diseases, Suva, Fiji, 10-12 February 2015. World Health Organization and Fiji Ministry of Health & Medical Services. <u>http://www.health.gov.</u> <u>fj/wp-content/uploads/2014/05/WHO-CCVBD-</u> Workshop-Book-2015-Pages-1.pdf
- 204. Adger, W.N., J. Barnett, F.S. Chapin, III, and H. Ellemor, 2011: This must be the place: Underrepresentation of identity and meaning in climate change decisionmaking. Global Environmental Politics, **11** (2), 1-25. http://dx.doi.org/10.1162/GLEP_a_00051

- 205. Warner, K. and K. van der Geest, 2013: Loss and damage from climate change: Local-level evidence from nine vulnerable countries. *International Journal of Global Warming*, **5** (4), 367-386. <u>http://dx.doi.org/10.1504/IJGW.2013.057289</u>
- 206. UNEP, 2016: Loss and Damage: The role of Ecosystem Services. UN Environment Programme (UNEP), Nairobi, Kenya, 70 pp. <u>http://collections.unu.edu/</u> view/UNU:5614
- 207. Kelley, C.P., S. Mohtadi, M.A. Cane, R. Seager, and Y. Kushnir, 2015: Climate change in the Fertile Crescent and implications of the recent Syrian drought. Proceedings of the National Academy of Sciences of the United States of America, **112** (11), 3241-3246. <u>http://</u>dx.doi.org/10.1073/pnas.1421533112
- 208. Gemenne, F., J. Barnett, W.N. Adger, and G.D. Dabelko, 2014: Climate and security: Evidence, emerging risks, and a new agenda. *Climatic Change*, **123** (1), 1-9. http://dx.doi.org/10.1007/s10584-014-1074-7
- 209. Kallis, G. and C. Zografos, 2014: Hydro-climatic change, conflict and security. *Climatic Change*, **123** (1), 69-82. <u>http://dx.doi.org/10.1007/s10584-013-0893-2</u>
- 210. Blondel, A., 2012: Climate Change Fuelling Resource-Based Conflicts in the Asia-Pacific. Asia-Pacific Human Development Report Background Papers Series 2012/12. United Nations Development Program, New York, NY, 96 pp. <u>https://www.uncclearn.org/</u> sites/default/files/inventory/undp304.pdf
- 211. Warner, K. and T. Afifi, 2014: Where the rain falls: Evidence from 8 countries on how vulnerable households use migration to manage the risk of rainfall variability and food insecurity. *Climate and Development*, **6** (1), 1-17. <u>http://dx.doi.org/10.1080/17</u> <u>565529.2013.835707</u>
- 212. Warner, K., C. Ehrhart, A. de Sherbinin, S. Adamo, and T. Chai-Onn, 2009: In Search of Shelter: Mapping the Effects of Climate Change on Human Migration and Displacement. Cooperative for Assistance and Relief Everywhere, Inc. (CARE), New York, NY, 26 pp. <u>http://</u> www.ciesin.columbia.edu/documents/clim-migrreport-june09_media.pdf
- 213. Corendea, C., V. Bello, and T. Bryar, 2015: Promoting Human Security and Minimizing Conflict Associated with Forced-Migration in the Pacific Region. Pacific Islands Forum Secretariat; UN University GCM and EHS, Tokyo, Japan, 33 pp. <u>https://gcm.unu.edu/</u> <u>publications/policy-reports/pacific-prejudice-andconflict-in-forced-migration-issues.html</u>

- 214. Campbell, J., 2008: International relocation from Pacific island countries: Adaptation failure? In International Conference on Environment, Forced Migration & Social Vulnerability, Bonn, Germany, 9-11 Oct 2008, 10 pp. <u>https://www.researchgate. net/publication/267963740_International_ Relocation_from_Pacific_Island_Countries_ Adaptation_Failure
 </u>
- 215. Hixson, L., B.B. Hepler, and M.O. Kim, 2012: The Native Hawaiian and Other Pacific Islander Population: 2010
 2010 Census Briefs: C2010BR-12. U.S. Census Bureau, Washington, DC, 22 pp. <u>https://www.census.gov/ prod/cen2010/briefs/c2010br-12.pdf</u>
- 216. Campbell, J. and O. Warrick, 2014: Climate Change and Migration Issues in the Pacific. UN Economic and Social Commission for Asia and the Pacific, Pacific Office, Fiji, 54 pp. <u>http://www.unescap.org/sites/</u> <u>default/files/Climate-Change-and-Migration-</u> Issues-in-the-Pacific.pdf
- 217. Republic of the Marshall Islands (RMI) Office of the President. Economic Policy Planning and Statistics Office, 2012: The RMI 2011 Census of Population and Housing: Summary and Highlights Only. Majuro, Marshall Islands, 23 pp. <u>https://www.doi.gov/sites/ doi.gov/files/migrated/oia/reports/upload/RMI-2011-Census-Summary-Report-on-Population-and-Housing.pdf</u>
- 218. Bartlett, T., 1995: "Three Years Later, Kauai Tourism Still Feels the Effect of Iniki's Blow." *Travel Weekly*, 1995/09/07/, 1-3.
- 219. Governor's Economic Recovery Committee, 1993: Imua: Kauai Beyond Hurricane Iniki. Honolulu, HI, 50 pp.
- 220. NOAA Central Pacific Hurricane Center, 1992: The 1992 Central Pacific Tropical Cyclone Season. NOAA Central Pacific Hurricane Center, Honolulu, HI, last modified 1992. <u>http://www.prh.noaa.gov/cphc/</u> <u>summaries/1992.php</u>
- 221. Monnereau, I. and S. Abraham, 2013: Limits to autonomous adaptation in response to coastal erosion in Kosrae, Micronesia. International Journal of Global Warming, **5** (4), 416-432. <u>http://dx.doi.org/10.1504/IJGW.2013.057283</u>

- 222. Corlew, L.K., V. Keener, M. Finucane, L. Brewington, and R. Nunn-Crichton, 2015: Using social network analysis to assess communications and develop networking tools among climate change professionals across the Pacific Islands region. Psychosocial Intervention, **24** (3), 133-146. <u>http://</u> dx.doi.org/10.1016/j.psi.2015.07.004
- 223. Pacific Regional Integrated Sciences and Assessments (RISA), 2016: Survey Report: User Input for Next Pacific Islands Regional Climate Assessment.
- 224. Melillo, J.M., T.C. Richmond, and G.W. Yohe, Eds., 2014: Climate Change Impacts in the United States: The Third National Climate Assessment. U.S. Global Change Research Program, Washington, DC, 841 pp. http://dx.doi.org/10.7930/J0Z31WJ2
- 225. Hadwen, W.L., B. Powell, M.C. MacDonald, M. Elliott, T. Chan, W. Gernjak, and W.G.L. Aalbersberg, 2015: Putting WASH in the water cycle: Climate change, water resources and the future of water, sanitation and hygiene challenges in Pacific Island Countries. Journal of Water Sanitation and Hygiene for Development, 5 (2), 183-191. <u>http://dx.doi.org/10.2166/washdev.2015.133</u>
- 226. Scheff, J. and D.M.W. Frierson, 2013: Scaling potential evapotranspiration with greenhouse warming. Journal of Climate, **27** (4), 1539-1558. <u>http://dx.doi.org/10.1175/JCLI-D-13-00233.1</u>
- 227. Chu, P.-S., Y.R. Chen, and T.A. Schroeder, 2010: Changes in precipitation extremes in the Hawaiian Islands in a warming climate. *Journal of Climate*, **23** (18), 4881-4900. http://dx.doi.org/10.1175/2010JCLI3484.1
- 228. Reynolds, M.H., P. Berkowitz, K.N. Courtot, and C.M. Krause, Eds., 2012: Predicting Sea-Level Rise Vulnerability of Terrestrial Habitat and Wildlife of the Northwestern Hawaiian Islands. USGS Open-File Report 2012-1182. U.S. Geological Survey Reston, VA, 139 pp. <u>https://pubs.usgs.gov/of/2012/1182/</u>
- 229. Helweg, D.A., V. Keener, and J.M. Burgett, 2016: Report from the Workshop on Climate Downscaling and Its Application in High Hawaiian Islands, September 16–17, 2015. USGS Open-File report 2016-1102. U.S. Geological Survey, Reston, VA, 25 pp. <u>http://pubs. er.usgs.gov/publication/ofr20161102</u>

- 230. Krauss, K.W., N. Cormier, M.J. Osland, M.L. Kirwan, C.L. Stagg, J.A. Nestlerode, M.J. Russell, A.S. From, A.C. Spivak, D.D. Dantin, J.E. Harvey, and A.E. Almario, 2017: Created mangrove wetlands store belowground carbon and surface elevation change enables them to adjust to sea-level rise. *Scientific Reports*, **7** (1), 1030. http://dx.doi.org/10.1038/s41598-017-01224-2
- Osland, M.J., L.C. Feher, K.T. Griffith, K.C. Cavanaugh, N.M. Enwright, R.H. Day, C.L. Stagg, K.W. Krauss, R.J. Howard, J.B. Grace, and K. Rogers, 2017: Climatic controls on the global distribution, abundance, and species richness of mangrove forests. *Ecological Monographs*, 87 (2), 341-359. <u>http://dx.doi. org/10.1002/ecm.1248</u>
- 232. Woodroffe, C.D., K. Rogers, K.L. McKee, C.E. Lovelock, I.A. Mendelssohn, and N. Saintilan, 2016: Mangrove sedimentation and response to relative sea-level rise. *Annual Review of Marine Science*, **8**(1),243-266.<u>http://</u> dx.doi.org/10.1146/annurev-marine-122414-034025
- 233. Fortini, L., J. Price, J. Jacobi, A. Vorsino, J. Burgett, K. Brinck, S. 'Ohukani'ohi'a Gon III, G. Koob, and E. Paxton, 2013: A Landscape-Based Assessment of Climate Change Vulnerability for All Native Hawaiian Plants. Technical Report HCSU-044. University of Hawai'i at Hilo, Hawai'i Cooperative Studies Unit, Hilo, HI, 134 pp. <u>http://hilo.hawaii.edu/hcsu/documents/</u> TR44_Fortini_plant_vulnerability_assessment.pdf
- 234. Bassiouni, M., R.M. Vogel, and S.A. Archfield, 2016: Panel regressions to estimate low-flow response to rainfall variability in ungaged basins. Water Resources Research, **52** (12), 9470-9494. <u>http://dx.doi.org/10.1002/2016WR018718</u>
- 235. Australian Bureau of Meteorology and CSIRO, 2014: ClimateVariability,ExtremesandChangeintheWestern Tropical Pacific: New Science and Updated Country Reports 2014. Australian Bureau of Meteorology and Commonwealth Scientific and Industrial Research Organisation (CSIRO), Melbourne, Australia, 358 pp. <u>https://www.pacificclimatechange.net/document/ climate-variability-extremes-and-change-westerntropical-pacific-new-science-and-updated</u>
- 236. Moberg, F. and P. Rönnbäck, 2003: Ecosystem services of the tropical seascape: Interactions, substitutions and restoration. Ocean & Coastal Management, **46** (1), 27-46. <u>http://dx.doi.org/10.1016/S0964-5691(02)00119-9</u>

- 237. Lehodey, P., I. Senina, B. Calmettes, J. Hampton, and S. Nicol, 2012: Modelling the impact of climate change on Pacific skipjack tuna population and fisheries. Climatic Change, **119** (1), 95-109. <u>http://</u> dx.doi.org/10.1007/s10584-012-0595-1
- 238. Senina, I., P. Lehodey, B. Calmettes, S. Nicol, S. Caillot, J. Hampton, and P. Williams, 2016: Predicting Skipjack Tuna Dynamics and Effects of Climate Change Using SEAPODYM with Fishing and Tagging Data. WCPFC-SC12-2016/EB WP-01, WCPFC-SC12-2016/ EB WP-01. Western and Central Pacific Fisheries Commission (WCPFC), Pohnpei State, Federated States of Micronesia, 70 pp. <u>https://www.wcpfc.int/ node/27443</u>
- 239. Matear, R.J., M.A. Chamberlain, C. Sun, and M. Feng, 2015: Climate change projection for the western tropical Pacific Ocean using a high-resolution ocean model: Implications for tuna fisheries. Deep Sea Research Part II: Topical Studies in Oceanography, 113, 22-46. http://dx.doi.org/10.1016/j.dsr2.2014.07.003
- 240. Choy, A., C. Wabnitz, M. Weijerman, P. Woodworth-Jefcoats, and J. Polovina, 2016: Finding the way to the top: How the composition of oceanic mid-trophic micronekton groups determines apex predator biomass in the central North Pacific. Marine Ecology Progress Series, **549**, 9-25. <u>http://dx.doi. org/10.3354/meps11680</u>
- 241. Karl, D.M. and M.J. Church, 2017: Ecosystem structure and dynamics in the North Pacific subtropical gyre: New views of an old ocean. Ecosystems, **20** (3), 433-457. http://dx.doi.org/10.1007/s10021-017-0117-0
- 242. Akutagawa, M., H. Williams, S. Kamaka'ala, and Native Hawaiian Rights Clinic, 2016: Traditional & Customary Practices Report for Mana'e (East) Moloka'i, Hawai'i. Office of Hawaiian Affairs, 140 pp. <u>http://dx.doi.</u> org/10.13140/RG.2.1.2697.5125
- 243. Gombos, M., S. Atkinson, and S. Wongbusarakum, 2013: Adapting to a Changing Climate: Guide to Local Early Action Planning (LEAP) and Management Planning. Micronesia Conservation Trust, Pohnpei, Federated States of Micronesia, 118 pp. <u>https://www. weadapt.org/knowledge-base/climate-adaptationtraining/adapting-to-a-changing-climateguide-to-local-early-action-planning-leap-andmanagement-planning</u>

- 244. McMillen, H., T. Ticktin, and H.K. Springer, 2017: The future is behind us: Traditional ecological knowledge and resilience over time on Hawai'i Island. Regional Environmental Change, **17** (2), 579-592. <u>http://dx.doi.org/10.1007/s10113-016-1032-1</u>
- 245. Abate, R.S. and E.A. Kronk Warner, Eds., 2013: Climate Change and Indigenous Peoples: The Search for Legal Remedies. Edward Elgar Publishing.
- 246. Kossin, J.P., T. Hall, T. Knutson, K.E. Kunkel, R.J. Trapp, D.E. Waliser, and M.F. Wehner, 2017: Extreme storms. Climate Science Special Report: Fourth National Climate Assessment, Volume I. Wuebbles, D.J., D.W. Fahey, K.A. Hibbard, D.J. Dokken, B.C. Stewart, and T.K. Maycock, Eds. U.S. Global Change Research Program, Washington, DC, USA, 257-276. <u>http://</u> dx.doi.org/10.7930/J07S7KXX
- 247. Stevens, L.E., R. Frankson, K.E. Kunkel, P.-S. Chu, and W. Sweet, 2017: State Climate Summary: Hawai'i. NOAA Technical Report NESDIS 149-HI. NOAA National Centers for Environmental Information, [Asheville, NC], 5 pp. <u>https://statesummaries.ncics.org/hi</u>
- 248. Knutson, T.R., J.J. Sirutis, M. Zhao, R.E. Tuleya, M. Bender, G.A. Vecchi, G. Villarini, and D. Chavas, 2015: Global projections of intense tropical cyclone activity for the late twenty-first century from dynamical downscaling of CMIP5/RCP4.5 scenarios. *Journal of Climate*, **28** (18), 7203-7224. <u>http://dx.doi.org/10.1175/JCLI-D-15-0129.1</u>
- 249. Hsiang, S.M., M. Burke, and E. Miguel, 2013: Quantifying the influence of climate on human conflict. Science, **341** (6151), 1235367. <u>http://dx.doi.</u> org/10.1126/science.1235367
- 250. Hsiang, S.M. and M. Burke, 2014: Climate, conflict, and social stability: What does the evidence say? *Climatic Change*, **123** (1), 39-55. <u>http://dx.doi.org/10.1007/s10584-013-0868-3</u>
- 251. Burrows, K. and P.L. Kinney, 2016: Exploring the climate change, migration and conflict nexus. International Journal of Environmental Research and Public Health, **13** (4), 443. <u>http://dx.doi.org/10.3390/ijerph13040443</u>
- 252. Buhaug, H., 2015: Climate-conflict research: Some reflections on the way forward. Wiley Interdisciplinary Reviews: Climate Change, **6** (3), 269-275. <u>http://dx.doi.org/10.1002/wcc.336</u>